## Level 3 Project Study Plan

## 2012 Cuyahoga River Environmental Monitoring

## (1) Objectives

The lower Cuyahoga River has been designated as one of 42 Great Lakes Areas of Concern (AOC) by the International Joint Commission. Past monitoring indicated impairment of aquatic biota in the river and was the basis of a Total Maximum Daily Load (TMDL) for the Lower Cuyahoga River. The causes of impairment to the river were classified as organic enrichment, toxicity, low dissolved oxygen, nutrients and flow alteration (Ohio EPA, 2003)<sup>1</sup>. Recent monitoring by the Northeast Ohio Regional Sewer District (NEORSD) and the Ohio EPA, however, has shown recovery in some reaches of the river. The purposes of this study, therefore, are to determine the attainment status of the river in relation to point and nonpoint sources of pollution and measure the magnitude of some potential causes of impairment.

During the course of the study, fish communities, benthic macroinvertebrate communities, habitat and water chemistry will be surveyed at ten sites in the Cuyahoga River between River Mile (RM) 16.20 and RM 0.20. The results from these surveys will be used to characterize the overall fish and macroinvertebrate community health in the river. Fish and macroinvertebrate community health will be evaluated through the use of Ohio EPA's Index of Biotic Integrity (IBI), Modified Index of Well-Being (MIwb), and Invertebrate Community Index (ICI). An examination of the specific characteristics of the biological communities will be used in conjunction with water quality data, the NEORSD Macroinvertebrate Field Sheet, and Qualitative Habitat Evaluation Index (QHEI) results in order to identify impacts to the communities. Results will be compared to historic data to show temporal as well as spatial trends. Water chemistry data will also be compared to the Ohio Water Quality Standards to determine attainment of applicable uses (Ohio EPA, 2009b).

Finally, the data collected from this study may be used to support three grants funded as part of the Great Lakes Restoration Initiative (GLRI). One of these grants is the *Cuyahoga River Larval Fish Study* funded by the U.S. Army Corps of Engineers that is being implemented by the Cuyahoga County Planning Commission. The second is a grant funded by the GLRI from the Cuyahoga County Department of Public Works titled *Cuyahoga AOC Urban Riparian Habitat Restoration*. The last one is the Ohio Department of Natural Resource's *Cuyahoga AOC Habitat and Fish Restoration Opportunities* grant. These projects are all focused on restoration of habitat and fish within the Cuyahoga River.

<sup>&</sup>lt;sup>1</sup> See appendix G for a list of all references.

## (2) Point/Nonpoint Sources

Point Sources	Nonpoint Sources
Tinkers Creek (RM 16.36)	Urban runoff
Mill Creek (RM 11.49)	Landfills
West Creek (RM 11.05)	Spills
Southerly WWTC (RM 10.57)	Agriculture
Ohio Canal (RM 8.78)	
Big Creek (RM 7.20)	
Combined Sewer Overflows	
Storm Sewer Overflows	

A map has been provided in section 6 to show point sources that may be influencing the water quality at each sample location. These sources, along with the ones listed in the table above, may be impacting the health of the fish and benthic macroinvertebrate communities in the Cuyahoga River watershed.

## (6) Sampling Locations

The following electrofishing and macroinvertebrate sample locations, listed from upstream to downstream, will be surveyed during the 2012 field season. Benthic macroinvertebrate and water chemistry collection sites are located near the midpoint of each electrofishing zone, indicated by RM, unless otherwise noted. GPS coordinates are recorded at the downstream end of each electrofishing zone.

## 2012 Cuyahoga River Environmental Monitoring March 16, 2012 – *Amended April 18, 2012*

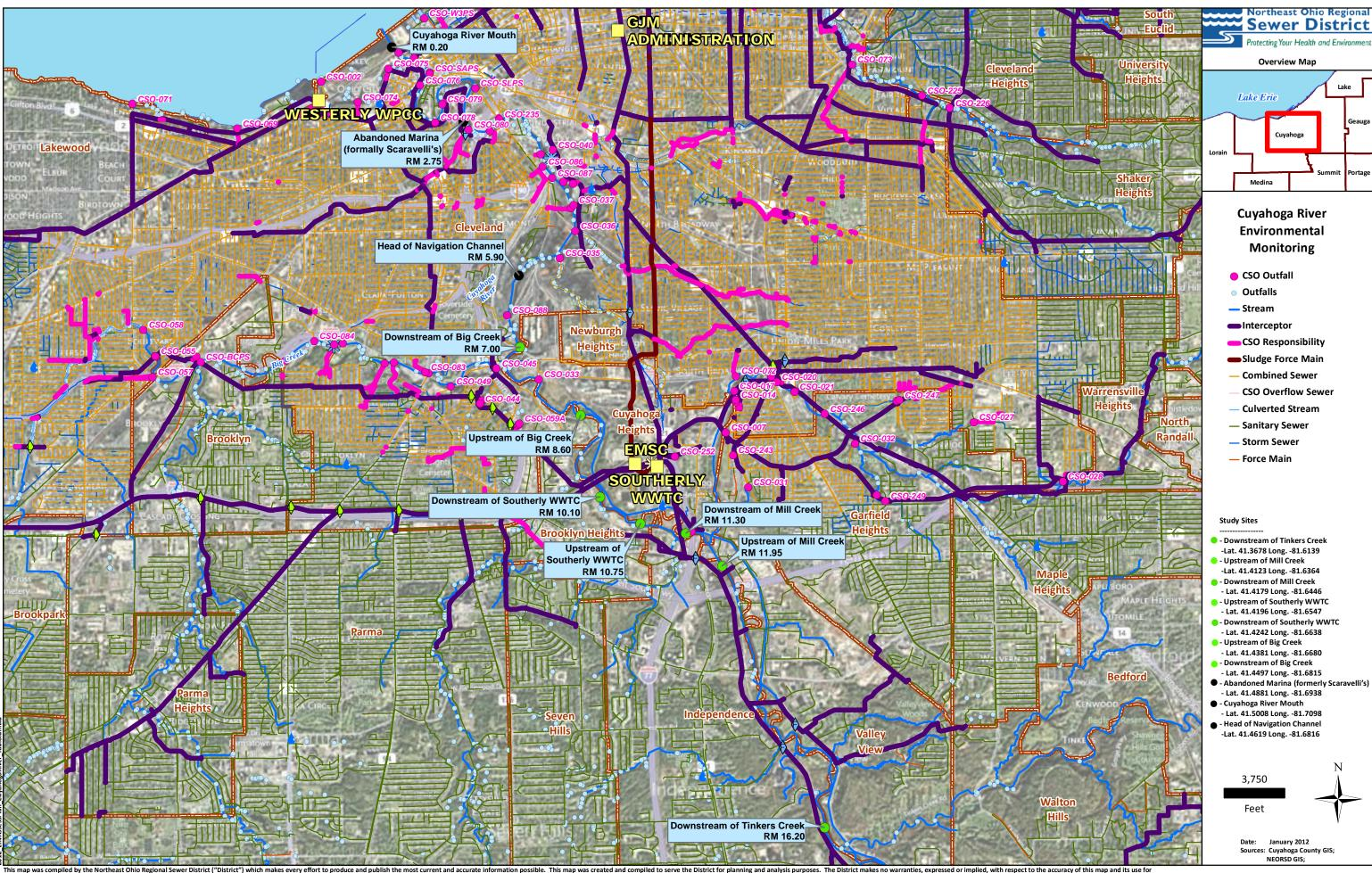
Location	Latitude	Longitude	River Mile	Description	HUC	Purpose
Downstream of Tinkers Creek	41.3678°N	81.6139°W	16.20	Downstream of confluence with Tinkers Creek near Old Riverview Road	04110002 - Cuyahoga	Background data for fish, habitat, macroinvertebrates, and chlorophyll <i>a</i>
Upstream of Mill Creek	41.4123°N 41.4101°N	81.6364°W 81.6346°W	12.10 <sup>2</sup> 11.95	Upstream of the confluence with Mill Creek (I-480)	04110002 - Cuyahoga	Evaluate Mill Creek discharge on fish, habitat and macroinvertebrates
Downstream of Mill Creek	41.4179°N	81.6446°W	11.30	Downstream of confluence with Mill Creek	04110002 - Cuyahoga	Evaluate Mill and West Creek discharges on fish, habitat and macroinvertebrates
Upstream of Southerly WWTC	41.4196°N	81.6547°W	10.75	Upstream of Southerly WWTC effluent discharge	04110002 - Cuyahoga	Evaluate West Creek and Southerly WWTC discharges on fish, habitat and macroinvertebrates and Southerly WWTC discharge on chlorophyll <i>a</i> levels
Downstream of Southerly WWTC	41.4242°N	81.6638°W	10.10	Downstream of Southerly WWTC effluent discharge	04110002 - Cuyahoga	Evaluate Southerly WWTC discharge on fish, habitat, macroinvertebrates, and chlorophyll <i>a</i> levels
Upstream of Big Creek	41.4381°N	81.6680°W	8.60	Upstream of the confluence with Big Creek	04110002 - Cuyahoga	Evaluate Big Creek discharge on fish, habitat and macroinvertebrates
Downstream of Big Creek	41.4497°N	81.6815°W	7.00	Downstream of the confluence with Big Creek/ Upstream of habitat restoration project	04110002 - Cuyahoga	Evaluate Big Creek discharge on fish, habitat and macroinvertebrates; Southerly WWTC discharge on chlorophyll <i>a</i> levels; and effectiveness of habitat restoration in navigation channel on fish
Head of Navigation Channel	41.4619°N	81.6816°W	5.90	Head of navigation channel/Upstream of artificial habitat near ArcelorMittal	04110002 - Cuyahoga	Evaluate effectiveness of habitat restoration in navigation channel on fish

<sup>.</sup> 

<sup>&</sup>lt;sup>2</sup> HD and water chemistry collection site

## 2012 Cuyahoga River Environmental Monitoring March 16, 2012 – *Amended April 18, 2012*

Location	Latitude	Longitude	River Mile	Description	HUC	Purpose
Abandoned Marina (formerly Scaravelli's)	41.4881°N	81.6938°W	2.75	Mid-navigation channel/Proposed site of GLRI habitat restoration project	04110002 - Cuyahoga	Evaluate effectiveness of habitat restoration in navigation channel on fish
Cuyahoga River Mouth	41.5008°N	81.7098°W	0.20	Near mouth of river in navigation channel	04110002 - Cuyahoga	Evaluate effectiveness of habitat restoration in navigation channel on fish



## The following sections are applicable to all NEORSD 2012 Project Study Plans

## (3) Parameters Covered

Fish specimens will be identified to species level, weighed, counted and examined for the presence of external anomalies including DELTs (deformities, eroded fins, lesions and tumors). An Ohio EPA Fish Data Sheet (Appendix G) will be completed during each assessment. Quantitative fish sampling is expected to be conducted at all locations.

Macroinvertebrate community assemblages will be collected from each location. The Midwest Biodiversity Insitute (MBI)<sup>1</sup> will identify and enumerate the specimens collected from each site. All specimens will be identified to the lowest practical taxonomic level as recommended in Ohio EPA's *Biological Criteria for the Protection of Aquatic Life, Volume III* (1987b)<sup>2</sup>. The NEORSD Macroinvertebrate Field Sheet (Appendix A) will be completed at each site during HD sample retrieval or when qualitative sampling is conducted.

Stream habitat will be measured by scoring components of the QHEI at all locations, including the substrate, instream cover, channel morphology, riparian zone, bank erosion, pool/glide and riffle/run quality and gradient. See Appendix H for an example of the QHEI Field Sheet.

Water chemistry samples will be collected at each electrofishing and macroinvertebrate sampling site included in the study. Water chemistry samples will be analyzed by NEORSD's Analytical Services Division. Appendix B lists the parameters to be tested along with the detection limits and practical quantitation limits. Field measurements for dissolved oxygen, pH, temperature, conductivity and turbidity will also be performed. A Surface Water Condition Sampling Field Data Form will be completed at each site during each sampling event (Appendix C).

Benthic and water column chlorophyll *a* samples may be collected from stream locations. Chemical and physical water quality parameters to be measured in conjunction with the chlorophyll *a* samples include total phosphorus, dissolved reactive phosphorus, nitrate+nitrite, alkalinity, turbidity and suspended solids.

1

<sup>&</sup>lt;sup>1</sup> The bid submitted by MBI has not yet been approved by The Northeast Ohio Regional Sewer District Board of Trustees at the time of this writing. An amended study plan will be submitted if the District is unable to enter into a contract with MBI and must contract this service with another vendor.

<sup>&</sup>lt;sup>2</sup> See Appendix K for a list of all references.

## (4) Field Collection and Data Assessment Techniques

Field collections for fish will be conducted at all stream locations. Sampling will be conducted using longline or boat electrofishing techniques and will consist of shocking all habitat types within a sampling zone, which are 0.15, 0.20 and 0.50 kilometers in length for headwater, wading, and boat sites, respectively. Headwater and wading sites will be sampled while moving from downstream to upstream. Boating sites will be sampled moving from upstream to downstream. The stunned fish will be collected and placed into a live well for later identification. The longline and boat electrofishing zones will be conducted between one to three times during the field season (June 15 - October 15).

Fish will be identified to the species level, weighed (wading and boat sites only), counted, and examined for the presence of external anomalies including DELTs. Fish easily identified (commonly collected from year to year) will be returned to the site from which they are collected, except for required vouchers. All species not identified in the field will be brought back to the laboratory for verification by NEORSD Level 3 Qualified Data Collectors (QDC's). If necessary, vouchers will be sent to The Ohio State University Museum of Biological Diversity for verification by the Curator and/or Associate Curator of Fish. Voucher specimens will be collected as described in section (14). Endangered species and those too large for preservation will not be collected as voucher specimens, but will instead be photographed. Photographed vouchers will include features that permit definitive identification of the particular species.

Fish will be preserved in 10 percent formalin in the field, soaked in tap water for 24 to 48 hours after 5 to 7 days, then transferred to solutions of 30 and 50 percent ethanol for 5 to 7 days each and, finally, to 70 percent ethanol for long-term storage. Specimens larger than six inches will be slit along the right side and then soaked in 10 percent formalin for approximately 10 to 14 days before being transferred to water and solutions of 30, 50 and 70 percent ethanol, respectively. Label information will include location (description and coordinates), date, time, collectors' names and sample identification code for each specimen collected.

Macroinvertebrate sampling will be conducted using quantitative and qualitative sampling techniques. Quantitative sampling will be done using a modified Hester-Dendy multi-plate artificial substrate sampler (HD) that is colonized for a six-week period. Multiple HD samplers will be installed at one or all sampling locations in case samplers are lost due to vandalism, burial, etc. and for the purposes of providing a replicate sample. Qualitative sampling will be conducted using a D-frame dip net when HD samplers are retrieved. The NEORSD Macroinvertebrate Field Sheet will be completed during sampling. NEORSD may

complete replicates as needed for additional information, training and identification purposes.

Macroinvertebrate voucher specimens for both quantitative and qualitative sampling will be collected as described in section (13). Macroinvertebrate community assemblages collected will be shipped to MBI for identification and enumeration. MBI will identify specimens to the lowest practical taxonomic level as recommended in Ohio EPA's *Biological Criteria for the Protection of Aquatic Life, Volume III* (1987b).

A detailed description of the sampling and analysis methods utilized in the fish community and macroinvertebrate community surveys, including calculations of the IBI, MIwb and ICI, can be found in Ohio EPA's *Biological Criteria for the Protection of Aquatic Life, Volumes II* (1987a) and *III* (1987b).

The QHEI, as described in Ohio EPA's *Methods for Assessing Habitat in Flowing Waters: Using the Qualitative Habitat Evaluation Index (QHEI)* (2006a) will be used to assess aquatic habitat conditions at each sample location.

Techniques used for water chemistry sampling and chemical analyses will follow the Manual of Ohio EPA Surveillance Methods and Quality Assurance Practices (2009a). Chemical water quality samples from each site will be collected with two 4-liter disposable polyethylene cubitainers with disposable polypropylene lids and two 473-mL plastic bottles. Bacteriological samples will be collected in a disposable sterile plastic bottle; if required, sodium thiosulfate may be used for preservation. All water quality samples will be collected as grab samples. One duplicate sample and one field blank will be collected at randomly selected sites at a frequency of not less than 10% of the total samples collected for this study plan. The acceptable relative percent difference (RPD) for field duplicate samples will be  $\leq$ 40 percent; results outside this range will trigger further evaluation and investigation into causes for disparities. RPD values above 40 percent, with results less than ten times the practical quantitation limit, will be reviewed on a case-by-case basis to determine if there is any merit for further investigation. Acid preservation of the samples, as specified in the NEORSD laboratory's standard operating procedure for each parameter, will occur in the field. Appendix B lists the analytical method, method detection limit and practical quantitation limit for each parameter analyzed. Field analyses include the use of either a YSI-556 MPS Multi-Parameter Water Quality Meter or YSI 600XL sonde to measure dissolved oxygen (DO), water temperature, conductivity and pH; and when necessary, a Hanna HI 98129 meter to measure pH and a Hach LDO meter to measured DO. Turbidity will be measured using either a Hach 2100P IS Portable Turbidimeter, or Hach 2100Q Portable Turbidimeter. Specifications for these meters have been included in Appendix D.

Benthic and water column chlorophyll *a* samples may be collected if time and resources allow. Sampling methods will follow those detailed in the NEORSD *Chlorophyll a Sampling and Field Filtering Standard Operating Procedure* (SOP-EA001-00 (Appendix F). A Chlorophyll *a* Sampling Field Sheet will be completed for each site (Appendix E), when applicable. Water chemistry grab samples will be collected at the same time using the methods discussed previously and will be analyzed for nutrients, turbidity, alkalinity and suspended solids.

Where possible, data assessment will include an analysis of temporal and spatial trends in the collected data. Species assemblages and individual metrics will be analyzed. Graphs that show current and historic QHEI, IBI, MIwb and ICI scores and how these scores compare to attainment status of biocriteria will be prepared. Water chemistry data collected will be compared to Ohio water quality standards as described in Ohio EPA's *State of Ohio Water Quality Standards Ohio Administrative Code Chapter 3745-1* (2009b) to determine whether any excursions from the applicable water quality criteria have occurred. It will also be used to determine any relationships among individual parameters and chlorophyll *a* concentrations. Comparisons between water quality and biological community health will only be made if at least three water quality samples have been collected from that site.

## (5) Stream Flow Measurement

Stream flow will be recorded for all locations during each electrofishing pass utilizing data from the United States Geological Survey (USGS) gauge station nearest the stream location, if applicable.

Stream flow will be measured with a Marsh-McBirney FloMate Model 2000 Portable Flow Meter or Global Water FP111 Flow Probe, which measure flow in feet per second, when HD samplers are installed and retrieved. See Appendix D for technical specifications for each flow meter.

## (7) Schedule

One to three electrofishing surveys will be conducted at headwater, wading and boat sites, between June 15 and October 15, 2012. Surveys will be conducted at least three weeks apart. Specific dates have not been scheduled. River flow and weather conditions will be assessed weekly to determine when each electrofishing pass will be conducted.

Artificial substrate samplers will be installed at stream locations once between June 15 and August 17, 2012, and retrieved six weeks later. Qualitative macroinvertebrate sampling will be conducted one time at all sites. Specific dates have not been scheduled. River flow and weather conditions will be assessed weekly to determine when the HD sampler installations and retrievals and qualitative sampling will be conducted.

QHEI habitat evaluations will be conducted one time between June 15 and October 15, 2012. These evaluations will be conducted around the same time as one of the electrofishing surveys.

Water chemistry samples will be collected a minimum of three times from stream locations between June 15 and October 15, 2012.

Benthic and water column chlorophyll *a* samples may be collected at least one time from stream locations between June 15 and October 15, 2012. These samples will be collected under low-flow conditions.

## (8) QA/QC

Quality assurance and quality control of sampling and analysis methods for habitat, fish, and macroinvertebrate evaluations will follow Ohio EPA's *Biological Criteria for the Protection of Aquatic Life, Volumes II* (1987a) and *III* (1987b) and *Methods for Assessing Habitat in Flowing Waters: Using the Qualitative Habitat Evaluation Index (QHEI)* (2006a).

Electrofishing equipment will be used according to the guidelines listed in the operation and maintenance manual provided by Smith-Root, Inc. Malfunctioning equipment will not be used to collect data. Proper steps will be taken to correct any problems as soon as possible, whether by repairing in the field, at the NEORSD Environmental and Maintenance Services Center, or by contacting the supplier or an appropriate service company.

All unidentifiable fish species will be brought back to the laboratory for verification by Level 3 QDC's and if necessary, sent to The Ohio State University Museum of Biological Diversity for verification by the Curator and/or Associate Curator of Fish. Voucher specimens will be collected as described in section (13). Endangered species and those too large for preservation will not be collected as voucher specimens, but will instead be photographed. Photographed vouchers will include features that permit definitive identification of the particular species.

All macroinvertebrate community assemblages from stream locations, except for any replicate samples, will be collected and shipped to MBI for identification and

enumeration. All specimens will be identified to the lowest practical taxonomic level as recommended in Ohio EPA's *Biological Criteria for the Protection of Aquatic Life, Volume III* (1987b). All macroinvertebrate specimens will be returned to NEORSD. At least two voucher specimens of each species, when available, will be separated into individual vials and kept as described in section (13). The remaining specimens for each site will be returned in a single container labeled with the site number and collection method and date. All specimens and accompanying chain-of-custody documentation will be retained by NEORSD and stored at the Environmental and Maintenance Services Center for a period not less than ten years.

Water samples obtained for chemical analyses will be collected, preserved (see section (4), labeled and then placed on ice inside the field truck. The field truck will remain locked at all times when not occupied/visible. Sampling activities, including sample time and condition of surface water sampled, will be entered in a field log book and on the Surface Water Condition Sampling Field Data Form (Appendix C). The samples will then be delivered immediately to the NEORSD Analytical Services cooler, after which the door to the cooler will be locked, and the samples will be transferred to the custody of Analytical Services. The most current NEORSD Analytical Services Quality Manual (effective date November 18, 2011) and associated Standard Operating Procedures are on file with Ohio EPA. The Quality Assurance Officer at Analytical Services will send updates, revisions and any information on document control to Ohio EPA as needed.

For benthic and water column chlorophyll *a* sampling, three filtrations will be performed for each sample. A field filtration blank will be submitted for every 20 samples.

## (9) Work Products

Within one year of completion of the project, fish data (species, numbers, weights, pollution tolerances, the incidence of DELT anomalies, IBI and MIwb scores), macroinvertebrate data (types and numbers of macroinvertebrates collected and ICI scores), habitat data (QHEI raw data and scores) and water chemistry results will be submitted to the Ohio EPA. Additionally, reports summarizing, interpreting, graphically presenting and discussing the IBI, MIwb, ICI and QHEI scores, chlorophyll *a* results, and any excursions from water quality standards may be prepared for internal use.

## (10) Qualified Data Collectors

The following Level 3 Qualified Data Collectors (QDC) will be involved with this study:

Name	Address	Email Address	Phone Number	QDC Specialty(s)
John W. Rhoades	4747 East 49 <sup>th</sup> Street Cuyahoga Hts., Ohio 44125	rhoadesj@neorsd.org	216-641-6000	QDC - 00008 CWQA/FCB/SHA/ BMB
Cathy Zamborsky	4747 East 49 <sup>th</sup> Street Cuyahoga Hts., Ohio 44125	zamborskyc@neorsd.org	216-641-6000	QDC - 00009 CWQA/SHA
Seth Hothem	4747 East 49 <sup>th</sup> Street Cuyahoga Hts., Ohio 44125	hothems@neorsd.org	216-641-6000	QDC - 00010 CWQA/FCB/SHA/ BMB
Kathryn Crestani	4747 East 49 <sup>th</sup> Street Cuyahoga Hts., Ohio 44125	crestanik@neorsd.org	216-641-6000	QDC - 00011 CWQA/SHA
Tom Zablotny	4747 East 49 <sup>th</sup> Street Cuyahoga Hts., Ohio 44125	zablotnyt@neorsd.org	216-641-6000	QDC - 00018 CWQA/FCB/SHA
Ron Maichle	4747 East 49 <sup>th</sup> Street Cuyahoga Hts., Ohio 44125	maichler@neorsd.org	216-641-6000	QDC - 00145 CWQA/SHA/BMB
Francisco Rivera	4747 East 49 <sup>th</sup> Street Cuyahoga Hts., Ohio 44125	riveraf@neorsd.org	216-641-6000	QDC - 00262 CWQA/SHA
Kristina Granlund	4747 East 49 <sup>th</sup> Street Cuyahoga Hts., Ohio 44125	granlundk@neorsd.org	216-641-6000	QDC - 00511 CWQA/SHA
Jillian Novak	4747 East 49 <sup>th</sup> Street Cuyahoga Hts., Ohio 44125	novakj@neorsd.org	216-641-6000	QDC - 00512 CWQA/SHA/BMB
Jonathan Brauer	4747 East 49 <sup>th</sup> Street Cuyahoga Heights, Ohio 44125	brauerj@neorsd.org	216-641-6000	QDC - 00663 SHA
Martin Knapp	Midwest Biodiversity Institute P.O. Box 2156 Columbus, Ohio 43221	martygator@hotmail.com	614-457-6000	QDC - 300 BMB

The following is a list of persons not qualified as Level 3 QDC's who may be involved in the project. Prior to the start of sampling, the project managers will explain to each individual the proper methods for sampling. Sampling will only be completed under the direct observation of a QDC. The lead project manager will be responsible for reviewing all reports and data analysis prepared by qualified personnel prior to completion.

Name	Address	Email Address	Phone Number
Nick Barille	4747 East 49 <sup>th</sup> Street Cuyahoga Hts., Ohio 44125	barillen@neorsd.org	216-641-6000
Joseph Carbonaro	4747 East 49 <sup>th</sup> Street Cuyahoga Hts., Ohio 44125	carbonaroj@neorsd.org	216-641-6000
Tim Dobriansky	4747 East 49 <sup>th</sup> Street Cuyahoga Hts., Ohio 44125	dobrianskyt@neorsd.org	216-641-6000
Kyle Frantz	4747 East 49 <sup>th</sup> Street Cuyahoga Hts., Ohio 44125	frantzk@neorsd.org	216-641-6000
Rae Grant	4747 East 49 <sup>th</sup> Street Cuyahoga Hts., Ohio 44125	grantr@neorsd.org	216-641-6000
Mark Matteson	4747 East 49 <sup>th</sup> Street	mattesonm@neorsd.org	216-641-6000

Name	Address	Email Address	Phone Number
	Cuyahoga Hts., Ohio 44125		
Denise Phillips	4747 East 49 <sup>th</sup> Street Cuyahoga Hts., Ohio 44125	phillipsd@neorsd.org	216-641-6000
Brandy Reischman	4747 East 49 <sup>th</sup> Street Cuyahoga Hts., Ohio 44125	reischmanb@neorsd.org	216-641-6000
Kevin Roff	4747 East 49 <sup>th</sup> Street Cuyahoga Hts., Ohio 44125	roffk@neorsd.org	216-641-6000
Frank Schuschu	4747 East 49 <sup>th</sup> Street Cuyahoga Hts., Ohio 44125	schuschuf@neorsd.org	216-641-6000
Wolfram von Kiparski	4747 East 49 <sup>th</sup> Street Cuyahoga Hts., Ohio 44125	vonkiparskiw@neorsd.org	216-641-6000
Kelly Boreman Summer Co-Op	4747 East 49 <sup>th</sup> Street Cuyahoga Hts., Ohio 44125	boremank@neorsd.org	216-641-6000
NEORSD Summer Co-op #2	4747 East 49 <sup>th</sup> Street Cuyahoga Hts., Ohio 44125	To Be Determined	216-641-6000
NEORSD Summer Co-op #3	4747 East 49 <sup>th</sup> Street Cuyahoga Hts., Ohio 44125	To Be Determined	216-641-6000
NEORSD Summer Co-op #4	4747 East 49 <sup>th</sup> Street Cuyahoga Hts., Ohio 44125	To Be Determined	216-641-6000

## (11) Contract laboratory contact information

Analysis of chemical and bacteriological samples will be completed by NEORSD Analytical Services Division. See Appendix J for NEORSD Analytical Services Division Certificate of Accreditation.

NEORSD Analytical Services Mr. Mark Citriglia 4747 East 49<sup>th</sup> Street Cuyahoga Heights, OH 44125 citrigliam@neorsd.org 216-641-6000

Any fish that is not positively identified in the field or at NEORSD will be sent to The Ohio State University Museum of Biological Diversity for verification by the Curator and/or Associate Curator of Fish. Fish will be identified to the species level.

Dr. Ted Cavender, Curator of Fish / Mr. Marc Kibbey, Associate Curator of Fish 1315 Kinnear Road, Columbus, Ohio 43212 <a href="mailto:cavender.1@osu.edu">cavender.1@osu.edu</a> / <a href="mailto:kibbey.3@osu.edu">kibbey.3@osu.edu</a> 614-292-7873

Identification of macroinvertebrates for stream locations will be completed by MBI (Columbus, Ohio). Benthic macroinvertebrates will be identified to the

lowest practical level as recommended by Ohio EPA (1987b). MBI contact information:

Mr. Chris Yoder Midwest Biodiversity Institute P.O. Box 21561 Columbus, Ohio 43221 yoder@rrohio.com 614-457-6000

## (12) Copy of ODNR collector's permit

See Appendix I for Ohio Department of Natural Resources Division of Wildlife Wild Animal Scientific Collection Permit.

## (13) Digital Catalog Statement

A digital photo catalog of all sampling locations will be maintained for 10 years and will include photos of the specific sampling location(s), the riparian zone adjacent to the sampling location(s) and the general land use in the immediate vicinity of the sampling location(s).

Print/Signature:	John W. Rhoades /	Date:
Tillia Digitatare.	Joini W. Idioudes	Butc.

## (14) Voucher Specimen Statement

NEORSD will maintain a benthic macroinvertebrate and fish voucher collection which includes two specimens, or appropriate photo vouchers, of each species or taxa collected during the course of biological sampling from any stream within the NEORSD's service area. When benthic macroinvertebrates from multiple surface waters are collected within the same year and identified by the same QDC, one voucher collection will be created to represent the specimens collected from those streams. When fish specimens from multiple surface waters are collected within the same year, one voucher collection will be created to represent the specimens collected from those streams. A separate collection for each sampling event will not be maintained.

NEORSD will provide specimens or photo vouchers to the Director upon request. This collection will be stored at the NEORSD's Environmental and Maintenance Services Center.

Print/	Signature:	John W. Rhoades /	Date:
(15)	I attest that including location la general lo	ocation Statement  It I will make available any and all but not limited to; the name of the atitude and longitude, sampling location information, the U.S. geological the purpose for data collection at a	water body sampled, sampling ation river mile where possible, gical survey HUC 8 number and
Print/	Signature:	John W. Rhoades /	Date:
(16)	It is anticic complete voucher c approval I to date, ha complete stating the amendme the contra	is not occurred. Once the contract the identification and create the vo eir role. The letter will be submitte int to the study plan will be submitt ct.	nd to create the macroinvertebrate
Print/	Signature:	John W. Rhoades /	Date:

## (17) Trespassing Statement

I have not been convicted or pleaded guilty to a Violation of section 2911.21 of the Revised Code (criminal trespass) or a substantially similar municipal ordinance within the previous five years.

Print/Signature:	John W. Rhoades /	Date:
Print/Signature:	Jonathan Brauer /	Date:
Print/Signature:	Kathryn Crestani /	Date:
Print/Signature:	Kristina Granlund/	Date:
Print/Signature:	Seth Hothem/	Date:
Print/Signature:	Ron Maichle /	Date:
Print/Signature:	Jillian Novak/	Date:
Print/Signature:	Francisco Rivera/	Date:
Print/Signature:	Thomas Zablotny/	Date:
Print/Signature:	Cathy Zamborsky/	Date:

## Appendix A

#### **NEORSD** Macroinvertebrate Field Sheet

Stream:	ream:				River Mile:			Year:		
Location:				Pro	ject:					
Drainage Area (r										
			Hester-D							
Install Date:								ed):		
Current at HD (f									Obtained: Ye	
Reinstall Date:					Crew I	nitials (Q	DC Circle	ed):		
Current (fps):		Depth	(cm):							
Reinstall Date:  Current (fps): Depth (cm)			()		Crew I	nitials (Q	DC Circle	ed):		
Current (Ips):		Depth	(cm):			_ Reason	.:			
			Samp	ling/Re	trieval l	Informat	ion			
Sampling Metho	d:	Hester-Den	dy	Dipnet	Su	rber	Core	Oth	ner:	
Sample ID	: HD:			Qualita	itive:			Other	:	
Sampling Date:				Cre	w Initial	s (QDC	Circled):			
IID Condition	Cumont	(fma).		Donth (			W	ton Tomon		9E / 9C
					(cm): Water Temp: Remarks:					
	Disturbe									
	Debris:			Cor	mments:					
	Silt/Soli	ds: No	one				Не	avy		
Dipnet-	Time Sa	mpled (min)	:	X	Numbe	r of Crev	/ <b>:</b>	= To	tal (min):	
Γ		Sampled:								
Samples Analyz	od Rv				ODC #	ı <b>.</b>		Doto		
Samples Analyz	eu by:							Date		
Elaw Candition		Elood				ondition			Intomoitton	t Dur
Flow Condition: Current Velocity		Flood Fast	Moderate			N	w int on-detect	ersuuai	Intermitten	t Dry
Channel Morpho		Natural	Channeli				covered)	Imi	oounded	
Bank Erosion:		Extensive	Moderate		Slight		one		y 0 <b>4.1.00 0</b>	
Riffle Developme	ent:	Extensive	Moderate	;	Sparse	Al	sent			
Riffle Quality:		Good	Fair		Poor		Embedo	led:	Yes No	•
Water Clarity:		Clear	Murky		Turbid			Other:		
Water Color:		None	Green		Brown	Gr	ey	Other:		
Canopy:		Open	75 %		50 %	2	5 %	Closed		
Comment Section	on:									

#### **Physical Characteristics Predominant Land Use (Left, Right or Both) Substrate Characteristics** Forest Urban Open Pasture Riffle Run Shrub Residential/Park Closed Pasture Mining/Construction Old Field Bedrock Rowcrop Wetland Boulder Industrial Other Rubble **Predominant Riparian Vegetation** Coarse Gravel Fine Gravel Left Right Type Sand Large Trees Silt Small Trees Clay/Hardpan Shrubs Detritus Grass/Weeds None Peat Muck Other **Margin Habitat** Fair Macrophytes Margin Quality: Good Poor Algae **Undercut Banks** Root Mats Artifacts Grass Water Willow Compaction (F,M,S) Shallows Clay/Hardpan Bulkhead Depth (Avg) Rip Rap

Width (Avg)			Other			
			Biological Character	ristics		
Riffle:			21010grum Claurenever	V= Very Abundant; A= Abundant; C= Commo	n; R= Rare	
Predominant	Organism:			Overall Amount (V=>151; A= 150-101;	C= 100-11; R= 10-1	
Other Comm	_	ns:		/ Porifera, Bryozoa		
Density:	High	Moderate	Low	/ / Turbellaria, Oligochaeta, I	Iirudinea	
Diversity:	High	Moderate	Low	/ Isopoda, Amphipoda		
·				/ Decapoda, Hydracarina		
Run:				Ephemeroptera		
Predominant	Organism:			Baetidae		
Other Comm	on Organism	ns:		Other		
Density:	High	Moderate	Low	/ Zygoptera, Anisoptera		
Diversity:	High	Moderate	Low	Plecoptera		
				Hemiptera		
Pool:				/ Megaloptera, Neuroptera		
Predominant	Organism:			Trichoptera		
Other Comm	on Organism	ns:		Hydropsychidae		
Density:	High	Moderate	Low	Other		
Diversity:	High	Moderate	Low	Coleoptera		
				Elimidae		
Margin:				Other		
Predominant	Organism:			Diptera		
Other Comm	on Organism	ns:		Chironomidae		
Density:	High	Moderate	Low	Other		
Diversity:	High	Moderate	Low	/ Gastropoda, Bivalvia		
				Other		
Other Notable Co	ollections:			Other		
				Other		

Field Narrative Rating: E VG G MG F P VP

## Appendix B

Parameter	Additional Name	Test	Minimum Detection Limit		
Alkalinity		EPA 310.2	1.5 mg/L	10 mg/L	
Chemical Oxygen Demand	COD	EPA 410.4	5 mg/L	10 mg/L	
Hexavalent Chromium	Hex Chrome	SM 3500 Cr D. 1	1 μg/L	5 μg/L	
Mercury	Hg	EPA 245.1	0.005 μg/L	0.050 μg/L	
Ammonia *	NH <sub>3</sub>	EPA 350.1	0.002 mg/L	0.010 mg/L	
Nitrite + Nitrate	$NO_2 + NO_3$	EPA 353.2	0.001 mg/L	0.010 mg/L	
Nitrite	NO <sub>2</sub>	SM 4500-N0 <sub>2</sub> B. 1	0.002 mg/L	0.010 mg/L	
Nitrate	NO <sub>3</sub>	EPA 353.2	0.001 mg/L	0.010 mg/L	
Soluble Phosphorus	Soluble-P	EPA 365.1	0.004 mg/L	0.010 mg/L	
Total Phosphorus	Total-P	EPA 365.1	0.001 mg/L	0.010 mg/L	
Chlorophyll a	Chlorophyll a	EPA 445.0	To be determined	2.0 μg/L	
Chloride	Chloride by IC	EPA 300.0	0.057 mg/L	5.000 mg/L	
Sulfate	Sulfate by IC	EPA 300.0	0.046 mg/L	5.000 mg/L	
Biological Oxygen Demand	BOD	SM 5210 <sup>1</sup>	2 mg/L	5 mg/L	
Silver	Ag	EPA 200.7	0.12 μg/L	1.00 μg/L	
Aluminum	Al	EPA 200.7	3.7 μg/L	10.0 μg/L	
Arsenic	As	EPA 200.7	0.31 μg/L	2.00 μg/L	
Barium	Ba	EPA 200.7	0.12 μg/L	2.00 μg/L	
Beryllium	Be	EPA 200.7	0.12 μg/L	1.00 μg/L	
Calcium	Ca	EPA 200.7	11.2 μg/L	275.0 μg/L	
Cadmium	Cd	EPA 200.7	0.022 μg/L	1.00 μg/L	
Cobalt	Co	EPA 200.7	0.15 μg/L	1.00 μg/L	
Chromium	Cr	EPA 200.7	0.25 μg/L	2.00 μg/L	
Copper	Cu	EPA 200.7	0.23 μg/L 0.17 μg/L	1.00 μg/L	
Iron	Fe	EPA 200.7	1.5 μg/L	10.00 μg/L	
Potassium	K	EPA 200.7	31.4 μg/L	275.0 μg/L	
Magnesium	Mg	EPA 200.7	40.9 μg/L	100.0 μg/L	
Manganese	Mn	EPA 200.7	0.038 μg/L	1.00 μg/L	
Molybdenum	Mo	EPA 200.7	0.31 μg/L	1.00 μg/L	
Sodium	Na	EPA 200.7	59.5 μg/L	500.0 μg/L	
Nickel	Ni	EPA 200.7	0.17 μg/L	2.00 μg/L	
Lead	Pb	EPA 200.7	0.39 μg/L	3.00 μg/L	
Antimony	Sb	EPA 200.7	0.61 μg/L	5.00 μg/L	
Selenium	Se	EPA 200.7	0.63 μg/L	5.00 μg/L	
Tin	Sn	EPA 200.7	13.4 μg/L	50.00 μg/L	
Titanium	Ti	EPA 200.7	0.22 μg/L	2.00 μg/L	
Thallium	Tl	EPA 200.7	1.10 μg/L	5.00 μg/L	
Vanadium	V	EPA 200.7	0.15 μg/L	1.00 µg/L	
Zinc	Zn	EPA 200.7	1.6 μg/L	10.00 μg/L	
Total Metals	Total Metals (calc.)	EPA 200.7		ιg/L)+(Ni μg/L)+(Zn μg/L)	
Hardness	Hardness (calc.)	EPA 200.7 <sup>1</sup>		Ca mg/L)+(4.118*Mg mg/L)	
Total Solids	TS TS	SM 2540 B <sup>1</sup>	0.5 mg/L	1.0 mg/L	
Total Suspended Solids	TSS	SM 2540 D <sup>1</sup>	0.5 mg/L	1.0 mg/L	
Total Dissolved Solids	TDS	SM 2540 C <sup>1</sup>	0.5 mg/L	1.0 mg/L	
Turbidity **	1100	EPA 180.1	0.1 NTU	0.2 NTU	
Escherichia coli	E. coli	EPA 1603 D	1 colony	0.2 NTO	
Field Parameter	2. con	Test	(Value Reported in)		
pH		EPA 150.1 <sup>1</sup>	(Value Reported in)  s.u.		
Conductivity		SM 2510A <sup>1</sup>			
Dissolved Oxygen	DO	SM 4500-0 G <sup>1</sup>	μs/cm		
		EPA 1701.1 1	mg/L °C		
Temperature Turbidity **	Temp	EPA 1/01.1 EPA 180.1	<u> </u>	NTU	
1 urbidity **		EPA 180.1	Ι	NIU	

<sup>\*</sup> NOTE: Listed MDL/PQL is for undistilled samples. Any samples that are required to be distilled will have a MDL = 0.044 mg/L, PQL = 0.100 mg/L

 $<sup>\</sup>ensuremath{^{**}}$  Turbidity will either be completed in the field or at the laboratory.

 $<sup>^{\</sup>rm 1}$  Standard Methods for the Examination of Water and Wastewater, 19th Edition



# 1 of 4

## Laboratory Scope of Accreditation

Page

Attachment to Certificate of Accreditation 005, expiration date November 30, 2012. This listing of accredited analytes should be used only when associated with a valid certificate of accreditation.

State Laboratory ID: 68-03670

EPA Lab Code: OH00300

(216) 641-6000

Northeast Ohio Regional Sewer District Analytical Services 4747 East 49th Street

Cuyahoga Heights, OH 44125

Program Non-Potable Water

Method			Analyte	Accre	editation Type	Primary	Effective Date
ASTM D4839-03	4.1	16.00	Total organic carbon (TOC)	Advance ,	NELAP	PA	11/17/2010
Colilert QT (SM 9223 E	3 20th Ed)		E. coli (Enumeration)		NELAP	PA	11/29/2007
Colilert QT (SM 9223 E	3 20th Ed)		Total coliform (Enumeration)		NELAP	PA	11/22/2010
EPA 1000.0			Pimephales promelas		NELAP	PA	1/8/2009
EPA 1002.0			Ceriodaphnia dubia		NELAP	PA	1/8/2009
EPA 160.4			Residue, volatile		NELAP	PA	10/22/2008
EPA 1600			Enterococci		NELAP	PA	11/22/2010
EPA 1603			E. coli (Enumeration)		NELAP	PA	11/29/2007
EPA 1631			Mercury		NELAP	PA	3/31/2008
EPA 1664 Rev A			Oil and grease		NELAP	PA	11/29/2007
EPA 180.1			Turbidity		NELAP	PA	12/31/2007
EPA 200.7			Aluminum		NELAP	PA	11/29/2007
EPA 200.7			Antimony		NELAP	PA	11/29/2007
EPA 200.7			Arsenic		NELAP	PA	11/29/2007
EPA 200.7			Barium		NELAP	PA	11/29/2007
EPA 200.7			Beryllium		NELAP	PA	11/29/2007
EPA 200.7			Cadmium		NELAP	PA	11/29/2007
EPA 200.7			Calcium		NELAP	PA	11/29/2007
EPA 200.7			Chromium		NELAP	PA	11/29/2007
EPA 200.7			Cobalt		NELAP	PA	11/29/2007
EPA 200.7			Copper		NELAP	PA	12/31/2007
EPA 200.7			Iron		NELAP	PA	11/29/2007
EPA 200.7			Lead		NELAP	PA	11/29/2007
EPA 200.7			Magnesium		NELAP	PA	11/17/2010
EPA 200.7			Manganese		NELAP	PA	11/29/2007
EPA 200.7			Molybdenum		NELAP	PA	11/29/2007
EPA 200.7			Nickel		NELAP	PA	11/29/2007
EPA 200.7			Potassium		NELAP	PA	12/31/2007
EPA 200.7			Selenium		NELAP	PA	11/29/2007
EPA 200.7			Silver		NELAP	PA	11/29/2007
EPA 200.7			Sodium		NELAP	PA	12/31/2007
EPA 200.7			Thallium		NELAP	PA	11/29/2007
EPA 200.7			Tin		NELAP	PA	11/29/2007
EPA 200.7			Titanium		NELAP	PA	11/29/2007
EPA 200.7			Vanadium		NELAP	PA	11/29/2007
EPA 200.7			Zinc		NELAP	PA	12/31/2007

The Pennsylvania Department of Environmental Protection Laboratory Accreditation Program is a NELAP recognized accrediting authority. Customers are urged to verify the laboratory's current accreditation standing. www.dep.state.pa.us Issue Date: 11/22/2011



## Laboratory Scope of Accreditation

Page 2 of 4

Attachment to Certificate of Accreditation 005, expiration date November 30, 2012. This listing of accredited analytes should be used only when associated with a valid certificate of accreditation.

State Laboratory ID: 68-03670

EPA Lab Code: OH00300

(216) 641-6000

Northeast Ohio Regional Sewer District Analytical Services

4747 East 49th Street

Cuyahoga Heights, OH 44125

Program	Non-Potab	le Water						
Method				Analyte	Acc	reditation Type	Primary	Effective Date
EPA 245.1	iri i	r V.		Mercury	The second line	NELAP	PA	11/29/2007
EPA 300.0			ILUX	Bromide		NELAP	PA	11/22/2010
EPA 300.0			1100	Chloride		NELAP	PA	11/22/2010
EPA 300.0				Fluoride		NELAP	PA	11/22/2010
EPA 300.0			1116	Nitrate as N		NELAP	PA	11/22/2010
EPA 300.0			P. 24	Nitrite as N		NELAP	PA	11/22/2010
EPA 300.0			ETTE I	Orthophosphate as P		NELAP	PA	11/22/2010
EPA 300.0				Sulfate		NELAP	PA	11/22/2010
EPA 3005A			11111	Preconcentration under acid		NELAP	PA	11/29/2007
EPA 3010A				Hot plate acid digestion (HNO3 + HCl)		NELAP	PA	11/29/2007
EPA 3015				Microwave-assisted acid digestion		NELAP	PA	11/29/2007
EPA 310.2				Alkalinity as CaCO3		NELAP	PA	11/17/2010
EPA 325.2			ETA .	Chloride		NELAP	PA	11/17/2010
EPA 350.1				Ammonia as N		NELAP	PA	11/29/2007
EPA 351.2				Kjeldahl nitrogen, total (TKN)		NELAP	PA	11/17/2010
EPA 353.2				Nitrate as N		NELAP	PA	11/29/2007
EPA 353.2				Total nitrate-nitrite		NELAP	PA	11/17/2010
EPA 365.1			162	Orthophosphate as P		NELAP	PA	11/29/2007
EPA 365.1			NII.	Phosphorus, total		NELAP	PA	10/22/2008
EPA 410.4				Chemical oxygen demand (COD)		NELAP	PA	11/29/2007
EPA 420.4				Total phenolics		NELAP	PA	11/17/2010
EPA 445				Chlorophyll A		NELAP	PA	11/22/2010
EPA 6010B			Ш	Aluminum		NELAP	PA	11/29/2007
EPA 6010B			TIV.	Antimony		NELAP	PA	11/29/2007
EPA 6010B			16	Arsenic		NELAP	PA	11/29/2007
EPA 6010B				Barium		NELAP	PA	11/29/2007
EPA 6010B			1	Beryllium		NELAP	PA	11/29/2007
EPA 6010B			CIBY -	Cadmium		NELAP	PA	11/29/2007
EPA 6010B			ENH C	Calcium		NELAP	PA	11/29/2007
EPA 6010B			HIN	Chromium		NELAP	PA	11/29/2007
EPA 6010B				Cobalt		NELAP	PA	11/29/2007
EPA 6010B				Copper		NELAP	PA	12/31/2007
EPA 6010B				Iron		NELAP	PA	11/29/2007
EPA 6010B				Lead		NELAP	PA	11/29/2007
EPA 6010B			lina 1	Magnesium		NELAP	PA	11/29/2007
EPA 6010B			1 1/4	Manganese		NELAP	PA	11/29/2007

The Pennsylvania Department of Environmental Protection Laboratory Accreditation Program is a NELAP recognized accrediting authority. Customers are urged to verify the laboratory's current accreditation standing. www.dep.state.pa.us Issue Date: 11/22/2011







(216) 641-6000

Page

## Laboratory Scope of Accreditation

Attachment to Certificate of Accreditation 005, expiration date November 30, 2012. This listing of accredited analytes should be used only when associated with a valid certificate of accreditation.

State Laboratory ID: 68-03670 EPA Lab Code: OH00300

Northeast Ohio Regional Sewer District Analytical Services

4747 East 49th Street

Program Non-Pota	able Water	r					
Method			Analyte	Accre	ditation Type	Primary	Effective Date
EPA 6010B	A3	7477	Molybdenum	111111111	NELAP	PA	11/29/2007
EPA 6010B			Nickel		NELAP	PA	11/29/2007
EPA 6010B			Potassium		NELAP	PA	12/31/2007
EPA 6010B			Selenium		NELAP	PA	11/29/2007
EPA 6010B			Silver		NELAP	PA	11/29/2007
EPA 6010B			Sodium		NELAP	PA	12/31/2007
EPA 6010B			Thallium		NELAP	PA	11/29/2007
EPA 6010B			Tin		NELAP	PA	11/29/2007
EPA 6010B			Titanium		NELAP	PA	11/29/2007
EPA 6010B			Vanadium		NELAP	PA	11/29/2007
EPA 6010B			Zinc		NELAP	PA	12/31/2007
EPA 7470			Mercury		NELAP	PA	11/29/2007
Enterolert			Enterococci (Enumeration)		NELAP	PA	11/22/2010
HACH 8048			Orthophosphate as P		NELAP	PA	11/22/2010
Lachat 10-204-00-1X			Cyanide		NELAP	PA	11/17/2010
OIA 1677			Available (free) cyanide		NELAP	PA	11/29/2007
SM 2340 B			Total hardness as CaCO3		NELAP	PA	10/22/2008
SM 2540 B			Residue, total		NELAP	PA	11/29/2007
SM 2540 C			Residue, filterable (TDS)		NELAP	PA	11/29/2007
SM 2540 D			Residue, nonfilterable (TSS)		NELAP	PA	11/29/2007
SM 2540 F			Residue, settleable		NELAP	PA	11/29/2007
SM 2550 B			Temperature, deg. C		NELAP	PA	10/22/2008
SM 3500-Cr B (20th ed.)			Chromium VI		NELAP	PA	11/29/2007
SM 4500-CN- C			Cyanide distillation		NELAP	PA	10/22/2008
SM 4500-CN- E			Total cyanide		NELAP	PA	11/29/2007
SM 4500-CN- G			Amenable cyanide		NELAP	PA	11/29/2007
SM 4500-Cl E			Total residual chlorine		NELAP	PA	11/29/2007
SM 4500-H+ B			pH		NELAP	PA	11/29/2007
SM 4500-NO2- B			Nitrite as N		NELAP	PA	11/29/2007
SM 4500-Norg B			Kjeldahl nitrogen, total (TKN)		NELAP	PA	10/22/2008
SM 4500-S D			Sulfide		NELAP	PA	11/22/2010
SM 5210 B			Biochemical oxygen demand (BOD)		NELAP	PA	11/29/2007
SM 5210 B			Carbonaceous BOD (CBOD)		NELAP	PA	11/29/2007
SM 9222 B			Total coliform (Enumeration)		NELAP	PA	11/22/2010
SM 9222 D			Fecal coliform (Enumeration)		NELAP	PA	11/29/2007
SM 9222 D			Fecal coliforms with chlorine present (Enumeration	1)	NELAP	PA	10/22/2008

The Pennsylvania Department of Environmental Protection Laboratory Accreditation Program is a NELAP recognized accrediting authority. Customers are urged to verify the laboratory's current accreditation standing.

www.dep.state.pa.us Issue Date: 11/22/2011



# 4 of 4

## Laboratory Scope of Accreditation

Page

Attachment to Certificate of Accreditation 005, expiration date November 30, 2012. This listing of accredited analytes should be used only when associated with a valid certificate of accreditation.

State Laboratory ID: 68-03670

EPA Lab Code: OH00300

(216) 641-6000

Northeast Ohio Regional Sewer District Analytical Services

4747 East 49th Street

Cuyahoga Heights, OH 44125

Program	Solid and Chemica	l Materi	als				
Method			Analyte	Accre	ditation Type	Primary	Effective Date
EPA 245.1	11 1/4		Mercury	market of the	NELAP	PA	11/22/2010
EPA 3051			Microwave digestion of solids (HNO3 only)		NELAP	PA	11/17/2010
EPA 6010B			Aluminum		NELAP	PA	11/22/2010
EPA 6010B			Antimony		NELAP	PA	11/22/2010
EPA 6010B			Arsenic		NELAP	PA	11/22/2010
EPA 6010B			Barium		NELAP	PA	11/22/2010
EPA 6010B			Beryllium		NELAP	PA	11/22/2010
EPA 6010B			Boron		NELAP	PA	11/22/2010
EPA 6010B			Cadmium		NELAP	PA	11/22/2010
EPA 6010B			Calcium		NELAP	PA	11/22/2010
EPA 6010B			Chromium		NELAP	PA	11/22/2010
EPA 6010B			Cobalt		NELAP	PA	11/22/2010
EPA 6010B			Copper		NELAP	PA	11/22/2010
EPA 6010B			Iron		NELAP	PA	11/22/2010
EPA 6010B			Lead		NELAP	PA	11/22/2010
EPA 6010B			Magnesium		NELAP	PA	11/22/2010
EPA 6010B			Manganese		NELAP	PA	11/22/2010
EPA 6010B			Molybdenum		NELAP	PA	11/22/2010
EPA 6010B			Nickel		NELAP	PA	11/22/2010
EPA 6010B			Potassium		NELAP	PA	11/22/2010
EPA 6010B			Selenium		NELAP	PA	11/22/2010
EPA 6010B			Silver		NELAP	PA	11/22/2010
EPA 6010B			Sodium		NELAP	PA	11/22/2010
EPA 6010B			Thallium		NELAP	PA	11/22/2010
EPA 6010B			Titanium		NELAP	PA	11/22/2010
EPA 6010B			Vanadium		NELAP	PA	11/22/2010
EPA 6010B			Zinc		NELAP	PA	11/22/2010



## Appendix C

## **NEORSD Surface Water Condition Sampling Field Data Form**

Stream:	Date:			
Gage Station and II	):	Daily Mean	Discharge:	ft <sup>3</sup> /s
Was this sample take	en during or following a wet v	veather event?	YES / NO	
Water Quality Meter	s Used:			
	River M			
	Partly Cloudy Overcast			
	termittent Minimal			
HD Status: Unkno	OK Buried wn (river to high) Mis			etfps
<u>Color:</u> Clear	Muddy	Tea Milky	Other:	
Odor: Normal	Petroleum Anaero	obic Sewage	Chemical	Other:
Surface Coating:	None Foam	Oily Scum	Other:	
F! 115	Conductivity (µmhos/	(cm):	Temperature (°	°C):
Field Parameters:				
	Dissolved Oxygen (mg/L):		Turbidity (NTU):	
General Comments:			Turbidity (NTU):	
General Comments:			Turbidity (NTU):	
General Comments:  Time (hrs):  Weather: Clear		ile (Site):  Light Rain/Show	Turbidity (NTU): _	ain
General Comments:  Time (hrs):  Weather: Clear Steady Rain	River Mi	ile (Site): t Light Rain/Show Other:	Turbidity (NTU): _	ain
General Comments:  Time (hrs):  Weather: Clear Steady Rain Flow: Dry In HD Status:	River Mi Partly Cloudy Overcast n Heavy Snow Melt termittent Minimal OK Buried	ile (Site):  t Light Rain/Show Other:  Baseline/Normal Out of Water	Turbidity (NTU):	ain d
General Comments:  Time (hrs):  Weather: Clear Steady Rain Flow: Dry In HD Status: Unkno	River Mi Partly Cloudy Overcast Heavy Snow Melt termittent Minimal OK Buried wn (river to high) Mis	ile (Site):  t Light Rain/Show Other:  Baseline/Normal Out of Water sing Not Installed	Turbidity (NTU):	ain  d etfps
General Comments:  Fime (hrs):  Weather: Clear Steady Rain Flow: Dry In HD Status: Unkno Color: Clear	River Mi Partly Cloudy Overcast Heavy Snow Melt termittent Minimal OK Buried wn (river to high) Mis	ile (Site):  t Light Rain/Show Other:  Baseline/Normal Out of Water sing Not Installed Tea Milky	rers Heavy Ra Elevated Floo H-D was Rese	ain  d etfps
General Comments:  Fime (hrs):  Weather: Clear Steady Rain Flow: Dry In HD Status: Unkno Color: Clear Odor: Normal	Partly Cloudy Overcast  Heavy Snow Melt  termittent Minimal  OK Buried  wn (river to high) Mis  Muddy  Petroleum Anaero	ile (Site):  t Light Rain/Show Other:  Baseline/Normal Out of Water sing Not Installed Tea Milky obic Sewage	rers Heavy Ra Elevated Floo H-D was Reserved Flow: Other:	ain  d etfps  Other:
General Comments:  Time (hrs):  Weather: Clear Steady Rain Flow: Dry In HD Status: Unkno Color: Clear Odor: Normal Surface Coating:	Partly Cloudy Overcast  Heavy Snow Melt  termittent Minimal  OK Buried  wn (river to high) Mis  Muddy  Petroleum Anaero  None Foam	ile (Site):  t Light Rain/Show Other:  Baseline/Normal Out of Water sing Not Installed Tea Milky obic Sewage Oily Scum	Turbidity (NTU):	ain  d etfps  Other:
General Comments:  Fime (hrs):  Weather: Clear Steady Rain Flow: Dry In HD Status: Unkno Color: Clear Odor: Normal	Partly Cloudy Overcast  Heavy Snow Melt  termittent Minimal  OK Buried  wn (river to high) Mis  Muddy  Petroleum Anaero  None Foam  Conductivity (µmhos/	ile (Site):  t Light Rain/Show Other:  Baseline/Normal Out of Water sing Not Installed Tea Milky blic Sewage Oily Scum	Turbidity (NTU):	ain  d etfps  Other:
General Comments:  Time (hrs):  Weather: Clear Steady Rain Flow: Dry In HD Status: Unkno Color: Clear Odor: Normal Surface Coating:	Partly Cloudy Overcast  Heavy Snow Melt  termittent Minimal  OK Buried  wn (river to high) Mis  Muddy  Petroleum Anaero  None Foam	ile (Site):  t Light Rain/Show Other:  Baseline/Normal Out of Water sing Not Installed Tea Milky blic Sewage Oily Scum	Turbidity (NTU):	ain  d etfps  Other:

## Appendix D

## YSI 556 Meter Specifications

## **14.1 Sensor Specifications**

Dissolved C	xygen	
Sensor Type		Steady state polarographic
Range:	% air sat 'n	• 0 to 500% air saturation
	mg/L % air sat'n	• 0 to 50 mg/L
Accuracy:	% air sat'n	• 0 to 200% air saturation:
-		$\pm 2\%$ of the reading or 2% air saturation;
		whichever is greater
		■ 200 to 500% air saturation:
		±6% of the reading
	mg/L	• 0 to 20 mg/L:
		$\pm 2\%$ of the reading or 0.2 mg/L; whichever is
		greater
		■ 20 to 50 mg/L:
		±6% of the reading
<b>Resolution:</b>	% air sat'n	■ 0.1% air saturation
	mg/L	■ 0.01 mg/L
Temperatu	ıre	
Sensor Type	<b>\</b> • <b>·</b> •	YSI Precision™ thermistor
Range:		-5 to 45°C
Accuracy:		±0.15°C
Resolution:		0.01°C
Conductiv	ity	·
Sensor Type	<b>:</b>	4-electrode cell with auto-ranging
Range:		0 to 200 mS/cm
Accuracy:		$\pm 0.5\%$ of reading or $\pm 0.001$ mS/cm; whichever is
•		greater–4 meter cable
		$\pm 1.0\%$ of reading or $\pm 0.001$ mS/cm; whichever is
		greater–20 meter cable
Resolution:		0.001 mS/cm to 0.1 mS/cm (range-dependent)
Salinity		
Sensor Type	<b>:</b>	Calculated from conductivity and temperature
Range:		0 to 70 ppt
Accuracy:		±1.0% of reading or 0.1 ppt; whichever is greater





The YSI 650 Multiparameter Display System

# Pure Data for a Healthy Planet ®

A powerful logging display for your data collection processes

## **YSI 650 Multiparameter Display System**

## Rugged and Reliable Display and Data Logging System

Easily log real-time data, calibrate YSI 6-Series sondes, set up sondes for deployment, and upload data to a PC with the feature-packed YSI 650MDS (Multiparameter Display System). Designed for reliable field use, this versatile display and data logger features a waterproof IP-67, impact-resistant case.

- Compatible with EcoWatch® for Windows® data analysis software
- User-upgradable software from YSI's website
- Menu-driven, easy-to-use interface
- Multiple language capabilities
- Graphing feature
- Three-year warranty

## Feature-Packed Performance

#### Battery Life

With the standard alkaline battery configuration of 4 C-cells, the YSI 650 will power itself and a YSI 6600 sonde continuously for approximately 30 hours. Or, choose the rechargeable battery pack option with quick-charge feature.

#### **Optional Barometer**

Temperature-compensated barometer readings are displayed and can be used in dissolved oxygen calibration. Measurements can be logged to memory for tracking changes in barometric pressure.

#### Optional GPS Interface

Designed to NMEA protocol, the YSI 650 MDS will display and log real-time GPS readings with a user supplied GPS interfaced with YSI 6-Series sondes.

#### Memory Options

Standard memory with 150 data sets, or a high-memory option (1.5 MB) with more than 50,000 data sets; both options with time and date stamp.

The 650MDS can be used with YSI sondes for spot sampling as well as short-term data logging.

Supply a GPS with NMEA 0183 protocol, connect with the YSI 6115 kit, and collect GPS data along with water quality data.

Upload data from the 650 to EcoWatch® for instant data viewing.





# To order, or for more information, contact YSI +1 937 767 7241 800 897 4151 (US) www.ysi.com

YSI Environmental +1 937 767 7241 Fax +1 937 767 9353 environmental@ysi.com

YSI Integrated Systems & Services +15087480366 Fax +15087482543 systems@ysi.com

SonTek/YSI +1 858 546 8327 Fax +1 858 546 8150 inquiry@sontek.com

YSI Gulf Coast +1 225 753 2650 Fax +1 225 753 8669 environmental@ysi.com

YSI Hydrodata (UK) +44 1462 673 581 Fax +44 1462 673 582 europe@ysi.com

YSI Middle East (Bahrain) +973 1753 6222 Fax +973 1753 6333 halsalem@ysi.com

YSI (Hong Kong) Limited +852 2891 8154 Fax +852 2834 0034 hongkong@ysi.com

YSI (China) Limited +86 10 5203 9675 Fax +86 10 5203 9679 beijing@ysi-china.com

YSI Nanotech (Japan) +81 44 222 0009 Fax +81 44 221 1102 nanotech@ysi.com



Yellow Springs, Ohio Facility

EcoWatch, Pure Data for a Healthy Planet and Who's Minding the Planet? are registered trademarks of YSI Incorporated. Windows is a registered trademark of the Microsoft Corporation.

©2007 YSI Incorporated Printed in USA 0707 E11-03



YSI incorporated
Who's Minding
the Planet?

## **YSI 650MDS Specifications**

<b>Temperature</b> Operating Storage		-10 to +60°C for visible display -20 to +70°C		
Waterproof Rating		IP-67 for both the standard alkaline battery configuration and for the rechargeable battery pack option		
Connector		MS-8; meets IP-67 specification		
Dimensions Width Length Weight with batteries		4.7 in, 11.9 cm 9 in, 22.9 cm 2.1 lbs, 0.91 kg		
Display		VGA; LCD with 320 by 240 pixels with backlight		
Power Standard Optional		4 alkaline C-cells with detachable battery cover Ni metal hydride battery pack with attached battery cover and 110/220 volt charging system		
Communications		RS-232 to all sondes, for data transfer to PC, and for software updates		
Optional GPS		NMEA 0183; requires user-supplied GPS and YSI 6115 Y-cable		
Backlight		4 LEDs illuminating LCD; user-selectable		
Keypad		20 keys, including instrument on/off, backlight on/off, enter, esc, 10 number/letter entry keys, 2 vertical arrow keys, 2 horizontal arrow keys, period key, and minus key		
Warranty		3 years		

Ordering Information	
650-01	Instrument, standard memory
650-02	Instrument, high memory
650-03	Instrument, standard memory, barometer
650-04	Instrument, high memory, barometer
6113	Rechargeable battery pack kit with 110 volt charger and adapter cable
616	Charger, cigarette lighter
4654	Tripod
614	Ultra clamp, C-clamp mount
5081	Carrying case, hard-sided
5085	Hands-free harness
5065	Form-fitted carrying case
6115	Y-cable for interface with user-supplied GPS system



The 650MDS can interface with any YSI sonde for

- spot sampling
- short-term studies
- surface and ground water monitoring
- water level monitoring

Packaged together, the 600QS system includes a 600R conductivity sonde, 650MDS, field cable, and additional sensor options such as pH, dissolved oxygen, ORP, and vented level.





The YSI 600XL and 600XLM

## YSI 600XL and 600XLM Sondes

## Measure multiple parameters simultaneously

The YSI 600XL and YSI 600XLM compact sondes measure eleven parameters simultaneously:

Temperature TDS
Conductivity pH
Specific Conductance ORP

Salinity Depth or Level

Resistivity Rapid Pulse<sup>™</sup> DO (% and mg/L)

### Connect with Data Collection Platforms

Either sonde can easily connect to the YSI 6200 DAS (Data Acquisition System), YSI EcoNet<sup>™</sup> or your own data collection platform, via SDI-12 for remote and real-time data acquisition applications.

## **Economical Logging System**

The YSI 600XLM is an economical logging system for long-term, *in situ* monitoring and profiling. It will log all parameters at programmable intervals and store 150,000 readings. At one-hour intervals, the instrument will log data for about 75 days utilizing its own power source. The 600XL can also be utilized in the same manner with user-supplied external power.

- Either sonde fits down 2-inch wells
- Horizontal measurements in very shallow waters
- Stirring-independent Rapid Pulse® dissolved oxygen sensor
- Field-replaceable sensors
- Easily connects to data collection platforms
- Available with detachable cables to measure depth up to 200 feet
- Compatible with YSI 650 Multiparameter Display System
- Use with the YSI 5083 flow cell for groundwater applications



Economical, multiparameter sampling or logging in a compact sonde

## Sensor performance verified\*

The 6820 **VZ** and 6920 **VZ** sondes use sensor technology that was verified through the US EPA's Environmental Technology Verification Program (ETV). For information on which sensors were performance-verified, turn this sheet over and look for the ETV logo.



To order, or for more info, contact YSI Environmental.

## +1 937 767 7241 800 897 4151 (US) www.ysi.com

YSI Environmental +1 937 767 7241 Fax +1 937 767 9353 environmental@ysi.com

Endeco/YSI +1 508 748 0366 Fax +1 508 748 2543 systems@ysi.com

SonTek/YSI +1 858 546 8327 Fax +1 858 546 8150 inquiry@sontek.com

YSI Gulf Coast +1 225 753 2650 Fax +1 225 753 8669 environmental@ysi.com

YSI Hydrodata (UK) +44 1462 673 581 Fax +44 1462 673 582 europe@ysi.com

YSI Middle East (Bahrain) +973 1753 6222 Fax +973 1753 6333 halsalem@ysi.com

YSI (Hong Kong) Limited +852 2891 8154 Fax +852 2834 0034 hongkong@ysi.com

YSI (China) Limited +86 10 5203 9675 Fax +86 10 5203 9679 beijing@ysi-china.com

YSI Nanotech (Japan) +81 44 222 0009 Fax +81 44 221 1102 nanotech@ysi.com



Yellow Springs, Ohio Facility

ROX and Rapid Pulse are trademarks and EcoWatch, Pure Data for a Healthy Planet and Who's Minding the Planet? are registered trademarks of YSI Incorporated.

©2007 YSI Incorporated Printed in USA 0107 E55-01



"Sensors with listed with the ETV logo were submitted to the ETV program on the Y18 GebUSD. Information on the performance characteristics of YSI water quality sensors can be found at wew, epagewiet, or call YSI at 800.897.4151 for the ETV erification report. Use of the ETV arms or logo does not imply approval or report. The of the ETV arms or logo does not imply approval or implied warranties or guarantees as to product performance.

YSI incorporated Who's Minding the Planet?°

## YSI 600XL & 600XLM Sensor Specifications

	Range	Resolution	Accuracy
Dissolved Oxygen % Saturation 6562 Rapid Pulse™ Sensor*	0 to 500%	0.1%	0 to 200%: ±2% of reading or 2% air saturation, whichever is greater; 200 to 500%: ±6% of reading
Dissolved Oxygen mg/L ET € 6562 Rapid Pulse™ Sensor*	0 to 50 mg/L	0.01 mg/L	0 to 20 mg/L: $\pm$ 0.2 mg/L or 2% of reading, whichever is greater; 20 to 50 mg/L: $\pm$ 6% of reading
Conductivity* 6560 Sensor*  ET	0 to 100 mS/cm	0.001 to 0.1 mS/cm (range dependent)	±0.5% of reading + 0.001 mS/cm
Salinity	0 to 70 ppt	0.01 ppt	±1% of reading or 0.1 ppt, whichever is greater
Temperature 6560 Sensor*  ET	-5 to +50°C	0.01°C	±0.15°C
pH 6561 Sensor* ET	0 to 14 units	0.01 unit	±0.2 unit
ORP	-999 to +999 mV	0.1 mV	±20 mV
Depth & Level Medium Shallow Vented Level	1	0.001 ft, 0.001 m 0.001 ft, 0.001 m 0.001 ft, 0.001 m	±0.4 ft, ±0.12 m ±0.06 ft, ±0.02 m ±0.01 ft, 0.003 m

<sup>•</sup> Report outputs of specific conductance (conductivity corrected to 25° C), resistivity, and total dissolved solids are also provided. These values are automatically calculated from conductivity according to algorithms found in Standard Methods for the Examination of Water and Wastewater (ed 1989).

YSI 600XL	& 600XLN	A Sonde Specifications
Medium		Fresh, sea or polluted water
Temperature	Operating Storage	-5 to +50°C -10 to +60°C
Communications		RS-232, SDI-12
Software		EcoWatch*
Dimensions 600XL   600XLM	Diameter Length Weight	1.65 in, 4.19 cm   1.65 in, 4.9 cm 16 in, 40.6 cm   21.3 in, 54.1 cm 1.3 lbs, 0.59 kg   1.5 lbs, 0.69 kg
Power Internal (	External 600XLM only)	12 V DC 4 AA-size alkaline batteries

YSI model 5083 flow cell and 600XL. This is an ideal combination for groundwater applications.



## HI 98129

## Combo pH/EC/TDS/Temperature Tester with Low Range EC



#### **Description**

The HI 98129 Combo waterproof tester offer high accuracy pH, EC/TDS and temperature measurements in a single tester! No more switching between meters for your routine measurements. The waterproof Combo (it even floats) has a large easy-to-read, dual-level LCD and automatic shut-off. pH and EC/TDS readings are automatically compensated for the effects of temperature (ATC). This technologically advanced tester has a replaceable pH electrode cartridge with an extendable cloth junction as well as an EC/TDS graphite electrode that resists contamination by salts and other substances. This gives these meters a greatly extended life. Your tester no longer needs to be thrown away when the pH sensor is exhausted.

The EC/TDS conversion factor is user selectable as is the temperature compensation coefficient (ß). Fast, efficient, accurate and portable, the Combo pH, EC/TDS and temperature tester brings you all the features you've asked for and more!

#### **Specifications**

Range	рН	0.00 to 14.00 pH
Range	EC	0 to 3999 μS/cm
Range	TDS	0 to 2000 ppm
Range	Temperature	0.0 to 60.0°C / 32 to 140.0°F
Resolution	рН	0.01 pH
Resolution	EC	1 μS/cm
Resolution	TDS	1 ppm
Resolution	Temperature	0.1°C / 0.1°F
Accuracy	рН	±0.05 pH
Accuracy	EC/TDS	±2% F.S.
Accuracy	Temperature	±0.5°C / ±1°F
Temperature		pH: automatic; EC/TDS: automatic with ß adjustable
Compensation		from 0.0 to 2.4% / °C
Calibration	рН	automatic, 1 or 2 points with 2 sets of memorized
		buffers
		(pH 4.01 / 7.01 / 10.01 or 4.01 / 6.86 / 9.18)
Calibration	EC/TDS	automatic, 1 point
TDS Conversion Factor	or	adjustable from 0.45 to 1.00
pH Electrode		HI 73127 (replaceable; included)
Environment		0 to 50°C (32 to 122°F); RH max 100%
Battery Type / Life		4 x 1.5V / approx. 100 hours of continuous use;
		auto-off after 8 minutes of non-use
Dimensions		163 x 40 x 26 mm (6.4 x 1.6 x 1.0")
Weight		100 g (3.5 oz.)

Corporate

Contact Us



Hach 20 Your formula for water analysis.

Username:
Register

View Order 0 item(s), Total: \$0

SEARCH

- » Catalog & Lit. Request
- » Join Hach Email List
- » Advanced Search

#### BROWSE BY

- » Product Category
- » Parameter
- » Product Brand

Live Help Available Chat Now! Chat Hours: M-F 8:00-3:00 MT

#### MY ACCOUNT

- » Favorite Items
- » My Orders/Quotes

#### INFORMATION CENTRAL

- » Download Resources
- » Information Guides

#### **SUPPORT**

- » Worldwide Distributors
- » Technical Training
- » Service Repair
- » Service Contracts

#### > TOOLS

- » Express Order Entry
- » MSDS Download
- » Certificate of Analysis

### WHAT'S NEW

#### CORPORATE

» Career Opportunities

#### CONTACT US

Hach Company PO Box 389 Loveland, CO 80539

**800-227-4224** 970-669-3050

Home Info Central Support Tools What's New

2100P IS Portable Turbidimeter

## Specifications

#### 2100P Portable Turbidimeter Specifications:

Ranges:

0-1000 NTU with automatic decimal point placement or manual range

selection of 0-9.99, 0-99.9 and 0-1000 NTU selection.

Accuracy:

 $\pm$  2% of reading plus stray light from 0 to 1000 NTU (stray light: <0.02 NTU)

Repeatability:

 $\pm$  1% of reading or  $\pm$  0.01 NTU, whichever is greater

Resolution:

0.01 NTU on lowest range

Sample Required: 15 mL

Power

Four AA alkaline batteries or optional 120 or 230 Vac battery eliminator.

Requirement:

Construction: Hi

High-impact ABS plastic shell

Dimensions:

22.2 x 9.5 x 8.9 cm (8.75 x 3.75 x 3.5")

Shipping Weight: 3.6 kg (8 lb)

Warranty:

Two years

Specifications subject to change.

#### MAIN PRODUCT PAGE

» 2100P IS Portable Turbidimeter

4 Go to top

Home | Info Central | Support | Tools | What's New | Corporate | Contact Us

© Copyright 2011 Hach Company

# LaMotte Solving Analytical Challenges Since 1919

SITE SEARCH

Home

What's New Support Where to Buy

About Us

Global Sales

Home > Water / Wastewater > Product Line > Instrumentation

**New Products** 

**Custom Test Kit Services** 

Product Line

Instructions / MSDS / COA

**Tech Support** 

Where to Buy

#### LaMotte Company

802 Washington Avenue PO Box 329 Chestertown, Maryland 21620 USA

Phone: 410.778.3100 USA: 800.344.3100 FAX: 410.778.6394

#### 2020we & 2020wi Portable Turbidity Meters

#### The Clear Choice for Turbidity Measurement!

Industry-leading precision, sensitivity, and dependability in one of the most innovative handheld meters available on the market!

- Waterproof to IP67
- Lithium rechargeable battery
- USB port
- 7 languages
- Backlit display
- EPA and ISO versions

2020we Complies with USEPA 180.1 Standard

Complies with ISO 7027 2020wi

Standard





Kit supplied with 0, 1, and 10 NTU standard, sample bottle, 4 sample tubes, USB cable, USB computer/wall adapter, and waterproof carrying case.

Order Co	des
1970-EPA	<b>2020we Kit:</b> Portable turbidity meter complies with USEPA 180.1 Standard
1970-ISO	2020wi Kit: Portable turbidity meter complies with ISO 7027 Standard

**Turbidity Specifications** 

Meter Features

Order Codes

Turbidity Specifi	cations:
Unit of Measure:	2020we: NTU, AU, ASBC, EBC 2020wi: FNU, FAU, ASBC, EBC
Range:*	0-4000 NTU/FNU, 0-10,500 ASBC, 0-150 EBC
Resolution:*	0.01 NTU/FNU 10.00-10.99 0.1 NTU/FNU 11.00-109.9 1 NTU/FNU 110-4000
Accuracy:*	From 0-2.5 NTU the accuracy is $\pm 0.05$ NTU From 2.5-100 NTU the accuracy is $\pm 2\%$ From 100 NTU the accuracy is $\pm 3\%$
Detection Limit:	0.05 NTU/FNU
Range Selection:	Automatic
Reproducibility:*	0.02 NTU/FNU or 1%
Light Source:	Tungsten (EPA) complies with EPA 180.1 Standard 860 LED (ISO) complies with ISO 7027

\*Over 600 NTU/FNU units expressed as AU/FAU

# geotech

# **Water Quality Turbidity Meter**

# Orion AQUAfast AQ4500 Turbidimeter

Thermo Electron introduces the Orion AQ4500 Turbidimeter which offers advanced features not available on any other benchtop or portable turbidimeter. The AQ4500 offers a dual source LED which allows readings that comply with both EPA 180.1 and ISO 7027. Turbidity can be read in the range of 0 - 1000 NTU with a choice of units: NTU, FTU, FNU, ASBC, and EBC. In the range of 0 - 40 NTU the AQ4500 offers a ratiometric range which will give EPA, GLI method 2 equivalent numbers. This portable field unit is truly IP67 waterproof with typical battery life of over 1000 hours on one set of batteries and datalog capacity of 100 points which can later be downloaded to a printer or computer. The AQ4500 accepts 24 mm cuvettes and comes with a two year warranty.

## **FEATURES**

- Nephelometric and Ratiometric measurements with Autoranging
- · Data log capacity of up to 100 data points
- Readings in the range of 0 1000 NTU with a choice of units:
   NTU, FTU, FNU, ASBC, or EBC
- Includes Turbidity Standards kit, rugged carrying case, and replacement cuvettes
- Orion AQ4500 is truly IP67 waterproof to a depth of 3 meters



	SPECIFI	CATIONS	
Type Principle of Operation Operating Modes Measurement Modes Ranges	Turbidity Meter Nepeholmetric Automatic Automatic	Repeatability Response Time Calibration Signal Averaging Sample Cell Size	± 1% of reading or 0.01 NTU < 8 seconds 1, 10, 100, 1000 NTU Yes 24 mm
Nephelometric EPA ISO - NEPH (7027) ISO - ABSB	0 - 4000 NTU	Sample Size Display RTC Input/Output Power	-12 mL Custom LED Yes RS-232 Serial Port Battery - four AA's (2,500 hours Alkaline, 10, 000 lithium)
	0 - 24.5 0 - 236 ± 2% of reading plus 0.01 NTU (0 - 500 NTU) ± 3% of reading (500 - 1000 NTU) ± 5% of reading (1000 - 2000 NTU)	Light Source Warranty	-40° to 140°F (-40° to -60°C) 90% RH at 30.0C max White, IR 2 years 8 lbs (3.63 kg)
Resolution	0.01 NTU (0 - 9.99) 0.1 NTU (10 -99.9) 1 NTU (100 - 1000)	Safety Rating	UL, CSA, CE, FCC

# CALL GEOTECH TODAY (800) 833-7958

Geotech Environmental Equipment, Inc. 2650 East 40th Avenue • Denver, Colorado 80205 (303) 320-4764 • (800) 833-7958 • FAX (303) 322-7242 email: sales@geotechenv.com website: www.geotechenv.com





Profile of the 6600EDS depicting (clockwise from bottom) temperature/conductivity, turbidity, Rapid Pulse™ dissolved oxygen, chlorophyll and pH/ORP—all of which (except conductivity) are kept free of fouling by the patented Clean Sweep® universal wiper assembly, as well as individual optical wipers.

A prototype 6600EDS after continuous deployment for 80 days in Buzzards Bay, MA. The sensor in the foreground is the active DO sensor. The sensor at top-right was used as a non-wiped fouling reference. Note extensive fouling by plant and animal species on the non-wiped

Pure
Data for a
Healthy
Planet.®

Sensor Performance verified by the EPA Environmental Technology Verification Program.\*

# **6600EDS Extended Deployment System**

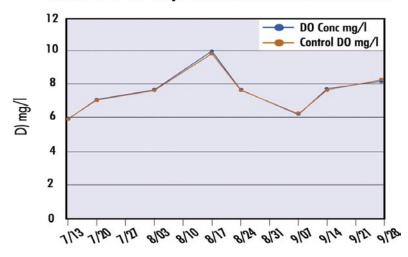
Measure over 10 parameters in severe fouling environments Featuring Patented Clean Sweep® Anti-fouling Technology

Building upon the unprecedented accuracy and reliability of YSI's stirring-independent Rapid Pulse™ dissolved oxygen system, as well as on the improved and proven wiped optical sensors, YSI offers the YSI 6600EDS (Extended Deployment System).

- Provides unprecedented DO accuracy and longevity in aggressive fouling environments
- Patented wiped fouling protection for turbidity, chlorophyll,
   DO, BGA, pH, and ORP sensors
- Ideal for extended, long-term deployments
- Virtually maintenance free
- Sensors are field-replaceable
- Integrates with DCPs (via RS-232 or SDI-12)

Initial field studies of the YSI 6600EDS show that the system provides unprecedented DO accuracy and longevity in aggressive fouling environments. The 6600EDS was inspected after 80 days of an ongoing deployment performance evaluation. The Rapid Pulse™ DO sensor performed within specifications throughout this deployment without the need for recalibration or cleaning. During this deployment, the instrument was removed once for battery replacement; none of the sensors was cleaned or recalibrated.

# 6600 EDS 80-Day DO Performance Evaluation



Remarkably close agreement (mean error 0.16mg/l) between the continuously deployed sonde and the control measurements was observed throughout an 80-day deployment.



# To order, or for more info, contact YSI

# +1 937 767 7241 800 897 4151 (US) www.ysi.com environmental@ysi.com

YSI Integrated Systems & Services +1 508 748 0366 systems@ysi.com

SonTek/YSI +1 858 546 8327 inquiry@sontek.com

YSI Gulf Coast +1 225 753 2650 gulfcoast@ysi.com

YSI Hydrodata (UK) +44 1462 673 581 europe@ysi.com

YSI Middle East (Bahrain) +973 39771055 halsalem@ysi.com

YSI India +91 9891220639 sham@ysi.com

YSI (Hong Kong) Limited +852 2891 8154 hongkong@ysi.com

YSI (China) Limited +86 10 5203 9675 beijing@ysi-china.com

YSI Nanotech (Japan) +81 44 222 0009 nanotech@ysi.com

YSI Australia +61 7 31621064 acorbett@ysi.com



ROX and Rapid Pulse are trademarks and Clean Sweep, EcoWatch, Pure Data for a Healthy Planet and Who's Minding the Planet? are registered trademarks of YSI Incorporated.

©2006 YSI Incorporated
Printed in USA 0809 E54-04

Sensors with listed with the ETV logo were submitted to the ETV program on the YSI 6600EDS. Information on the performance characteristics of YSI water quality sensors can be found at www.epa.gov/etv, or call YSI at 800.897.4151 for the ETV venification report. Use of the ETV name or logo does not imply approval or certification of this product nor does it make any explicit or implied warranties or guarantees as to product performance.

# Sensor performance verified\*

The 6600EDS uses sensor technology that was performance-verified through the US EPA's Environmental Technology Verification Program (ETV). For information on which sensors were performance-verified, look for the ETV logo.



# YSI 6600EDS Sensor Specifications

		Range	Resolution	Accuracy
Dissolved Oxyge % Saturation 6562 Rapid Pulse	EIA	0 to 500%	0.1%	0 to 200%: $\pm 2\%$ of reading or 2% air saturation, whichever is greater; 200 to 500%: $\pm 6\%$ of reading
Dissolved Oxyge mg/L 6562 Rapid Pulse	ETV	0 to 50 mg/L	0.01 mg/L	0 to 20 mg/L: $\pm$ 0.2 mg/L or 2% of reading, whichever is greater; 20 to 50 mg/L: $\pm$ 6% of reading
Conductivity** 6560 Sensor*	ET✔	0 to 100 mS/cm	0.001 to 0.1 mS/cm (range dependent)	±0.5% of reading + 0.001 mS/cm
Salinity		0 to 70 ppt	0.01 ppt	$\pm 1\%$ of reading or 0.1 ppt, whichever is greater
Temperature 6560 Sensor*	ET✔	-5 to +50°C	0.01°C	±0.15°C
pH 6561 Sensor*	ET✔	0 to 14 units	0.01 unit	±0.2 unit
ORP		-999 to +999 mV	0.1 mV	±20 mV
Depth	Deep Medium Shallow Vented Level	0 to 656 ft, 200 m 0 to 200 ft, 61 m 0 to 30 ft, 9.1 m 0 to 30 ft, 9.1 m	0.001 ft, 0.001 m 0.001 ft, 0.001 m 0.001 ft, 0.001 m 0.001 ft, 0.001 m	±1 ft, ±0.3 m ±0.4 ft, ±0.12 m ±0.06 ft, ±0.02 m ±0.01 ft, 0.003 m
Turbidity* 6136 Sensor*	<b>ET</b> ✓	0 to 1,000 NTU	0.1 NTU	±2% of reading or 0.3 NTU, whichever is greater.
Rhodamine*		0-200 μg/L	0.1 μg/L	±5% reading or 1 μg/L, whichever is greater

 • Maximum depth rating for all standard optical sensors is 200 feet, 61 m. Also available in Deep Depth option: 656 feet, 200 m.

\*\*In YSI AMCO-AEPA Polymer Standards.

 Report outputs of specific conductance (conductivity corrected to 25° C), resistivity, and total dissolved solids are also provided. These values are automatically calculated from conductivity according to algorithms found in Standard Methods for the Examination of Water and Wastewater (ed 1989).

	Range	Detection Limit	Resolution	Linearity
BGA - Phycocyanin*	~0 to 280,000 cells/mL <sup>†</sup> 0 to 100 RFU	~220 cells/mL§	1 cell/mL 0.1 RFU	R <sup>2</sup> > 0.9999**
BGA - Phycoerythrin*	~0 to 200,000 cells/mL <sup>†</sup> 0 to 100 RFU	~450 cells/mL <sup>§§</sup>	1 cell/mL 0.1 RFU	R <sup>2</sup> > 0.9999***
Chlorophyll* 6025 Sensor*  ET✓	~0 to 400 µg/L 0 to 100 RFU	~0.1 μg/L <sup>§§§</sup>	0.1 μg/L Chl 0.1% RFU	R <sup>2</sup> > 0.9999****
Maximum depth rating for all standard optical probes is 200 feet, 61 m. Also available in Deep Depth option 656 ft 200 m.  BGA = Blue-Green Algae RFU = Relative Fluorescence Units     = Approximately	† Explanation of Ranges can be found in the 'Principles of Operation' section of the 6-Series Manual.	§ Estimated from cultures of <i>Microcystis aeruginosa</i> . §§ Estimated from cultures <i>Synechococcus sp.</i> §§§ Determined from cultures of <i>Isochrysis sp.</i> and chlorophyll <i>a</i> concentration determined via extractions		**Relative to serial dilution of Rhodamine WT (0-400 ug/L). ***Relative to serial dilution of Rhodamine WT (0-8 ug/L). ****Relative to serial dilution of Rhodamine WT (0-500 ug/L).

# **YSI 6600EDS Sonde Specifications**

Medium		Fresh, sea or polluted water	Software		EcoWatch*
Temperature	Operating Storage	-5 to +50°C -10 to +60°C	Length,	gth, depth	3.5 in, 8.9 cm 19.6 in, 34.3 cm 21.6 in, 54.9 cm 7 lbs, 3.18 kg
Communications		RS-232, SDI-12	Power	External Internal	12 V DC 8 C-size alkaline batteries



# Global Water 800-876-1172 • globalw.com

VII. Specifications

Range: 0.3-19.9 FT/S (0.1-6.1 M/S)

Accuracy: 0.1 FT/S (0.1 M/S)

Averaging: True digital running average

Updated once per second

Display: LCD, Glare and UV Protected

Sensor Type: Turbo-Prop propeller with

magnetic pickup

Length and Weight: FP111: 3' to 6', 2 Lbs.

FP211: 5' to 15', 3 Lbs.

FP311: 2.5' to 5.5', 2 Lbs.

Shipping Weight (US): FP111: 10 lbs.

FP211: 13 lbs FP311: 5 Lbs.

Materials: Probe: PVC and anodized

aluminum with stainless steel

water bearing

Computer: ABS/Polycarbonate housing with polyester overlay

Power: Internal Lithium, A

Internal Lithium, Approx 5 year life Non-Replaceable

-20° to 70° C (-4° to 158° F) Non-Freezing


Storage Temperature: -30° to 80° C (-22° to 176° F)

# VIII. Maintenance

a. Probe Handle:

Operating Temperature:

When the Flow Probe expansion joint becomes submerged, water will enter the Probe handle. After use, dry the Probe by separating the two handle sections, draining the water inside the Probe handle, and letting the handle dry out in a warm place before reassembling. The Flow Probe handle can be cleaned with mild soap and water. You should not submerge the top of the pole and the computer. If the computer gets submerged, remove it from the Flow Probe and dry with a soft cloth



MODEL 2000 PORTABLE FLOWMETER INSTRUCTION MANUAL

# **SPECIFICATIONS**

# **Velocity Measurement**

Method

Electromagnetic

Zero Stability

 $\pm 0.05$  ft/sec

Accuracy

 $\pm$  2% of reading + zero stability

Range

-0.5 to +19.99 ft/sec

-0.15 m/sec to +6 m/sec

# **Power Requirements**

**Batteries** 

Two D Cells

Battery Life Continuous ON hours

Alkaline 25-30

NiCad 10-15 per charge

External Power Supply (Optional)

120 V, 1 W or 220 V, 1 W

# **Water Resistant Electronic Case**

Submersible

One Foot for 30 Seconds

# **Outputs**

Display

31/2 Digit

Signal Output Connector (Optional)

Analog 0.1 V = 1 ft/sec or 1 m/sec

2 V = Full Scale

# **Materials**

Sensor

Polyurethane

Cable

Polyurethane jacket

**Electronic Case** 

High Impact Molded Plastic

# Weight

3 lb 9 oz with case and 20 ft of cable

2 lb 10 oz without sensor and cable

# **Temperature**

Open-Channel-Velocity Sensor

 $32^{\circ}$  F to  $160^{\circ}$  F ( $0^{\circ}$  C to  $72^{\circ}$  C)

Full-Pipe Sensor (S/S Insertion Tube)

32° F to 160° F (0° C to 72° C) @ 250 psi

Electronics

32° F to 122° F (0° C to 50° C)

# Appendix E

# NEORSD Chlorophyll a Sampling Field Sheet

Stream:				Collectors	:			
Location:_				Date:				
RM:				Time:				
Lat/Long:_								
Number of	Rocks:		Total Area Scra	ped:	cm <sup>2</sup>			<b>-</b>
Diameter of	f individual s	scrape	Area of individu	al scrape		Diameter to Ard Diameter (cm)		
			1			1.6	2.011	
	<del></del>		2			1.7	2.27	
	<del></del>		3			1.8	2.545	
			4			1.9	2.835	
			5			2.0	3.142	
			6			2.1	3.464	
			7			2.2	3.801	
8			8			2.3	4.155	_
9			9			<b>-</b>	, ,	
10			10			Total Sample V		
11			11		Filter 1	LABLynx ID		
12	<del></del>		12			Vol	ml	
13			13		<b>-</b> ''' 0			
14			14		Filter 2	LABLynx ID		
	<del></del>		15			Vol	mı	
			16		<b>5</b> 110	LADL . ID		
			17		Filter 3	LABLynx ID		
			18			Vol	mı	
			19					
	<del></del>		20		,			
			21			Nater Column C		•
			22		Filter 1	LABLynx ID		
			23			Vol	mı	
			24		F''' 0			
25			25		Filter 2	LABLynx ID		
			Total:			Vol	mı	
					Filter 3	LABLynx ID		
						Vol	ml	
Flow:	None	Low	Normal	Elevated		High		
Turbidity:	Clear	Low	Moderate*	High*				
•	Jioui			9				
*Explain								
Sky:	Overcast	Cloudy	Partly Cloudy	Mostly Cle	ear	Clear		
Canopy:	Open	Mostly Open	Partly Closed	Closed				

Narrow L R Moderate L R Wide L R

Riparian None

Downstream Channel Direction	Record two most predominate substrates with an X, and check all present.
330° N 30° 60° 270° W E 90° 120° 120°	Riffle Run Reach Boulder/Slabs Bedrock Boulder/Slabs Cobble Gravel Sand Silt Hardpan Detritus Artificial
Clinometer  Left Bank°  Right Bank°	Substrate Origin LimestoneTillsRip-rap SandstoneShaleWetlands LacustrineHardpanCoal Fines
Left Bank° Right Bank°	Silt HeavyModerateNormalNone
Left Bank° Right Bank°	EmbeddednessExtensiveModerateNormalNone
Stream Widthsmmm	

Length of Reach: \_\_\_\_\_m

Stream Drawing

# Appendix F



Approvals

# Water Quality Industrial Surveillance 4747 East 49<sup>th</sup> Street Cuyahoga Hts., OH 44125

# Chlorophyll a Sampling and Field Filtering SOP-EA001-01

Effective Date: 03/28/2011



	1
Prepared By: Seth Hothem Sex Notted	Date: 3/25/11
	1 /
Reviewed By Supervisor: John Rhoades	Date: 03/25/11
	1
Approved By Manager: Scott Broski	Date: 3(25/11
	-1 (
Approved By Superintendent: Frank Foley	Date: 3/25/10

Chlorophyll a Sampling and Field Filtering

Page 2 of 9

# Table of Contents

1.0	SCOPE AND APPLICATION	3
2.0	SUMMARY OF METHOD	3
3.0	DEFINITIONS	3
4.0	QUALIFIED PERSONNEL	3
5.0	EQUIPMENT AND SUPPLIES	3
6.0	PROCEDURE	
7.0	REFERENCES	
8.0	REVISION HISTORY	. 8

SOP Number: EA001	Revision 01	Chlorophyll a Sampling and Field Filtering	Page 3 of 9

# 1.0 Scope and Application

1.1 The chlorophyll a sampling procedures provided herein apply to the collection of samples from streams by the WQIS Environmental Assessment group. Chlorophyll a is a pigment used by plants in the photosynthesis process and can be used to estimate the amount of algal biomass in a system. Sampling is usually conducted in the summer during low flow periods, when algal productivity is expected to be the highest.

# 2.0 Summary of Method

2.1 Two different types of chlorophyll a samples are collected for each site to determine algal production. Benthic chlorophyll a samples are collected to determine algal biomass that is attached to the stream substrate. Water column chlorophyll a samples are collected to determine algal biomass that has sloughed off from the substrate. Samples that are collected are homogenized and then filtered through glass fiber filters. Filtering is either completed in the field or at the Environmental Maintenance and Services Center (EMSC). The time required for sampling with three individuals is approximately one hour per site.

# 3.0 Definitions

3.1 Clinometer- device used to determine angles of incline for canopy cover

# 4.0 Qualified Personnel

4.1 If data is needed to be credible, at least one person conducting the evaluation is a certified Ohio EPA Level III Qualified Data Collector for chemical water quality assessment.

# 5.0 Equipment and Supplies

- 5.1 Equipment and Supplies for Collection of Benthic Samples
  - 5.1.1 Waders
  - 5.1.2 Buckets
  - 5.1.3 Clinometer

SOP Number: EA001	Revision 01	Chlorophyll <i>a</i> Sampling and Field Filtering  Page 4 of 9
	5.1.4 GPS	
	5.1.5 NEO	RSD Chlorophyll a Sampling Field Sheet
	5.1.6 Chise	:1
	5.1.7 Glov	es, nitrile or shoulder length
	5.1.8 Clipb	oard
	5.1.9 Writi	ng implement
5.2	Equipment an	d Supplies for Processing Benthic Samples
	5.2.1 Non-	functioning ball-point pen
	5.2.2 Medi	um or hard bristle brush (diameter less than or equal to 20 mm)
	5.2.3 Elect	ric drink stirrer
	5.2.4 Force	eps
	5.2.5 Cont	ainer for algal slurry
	5.2.6 Grad	uated cylinder
	5.2.7 Squi	t bottles filled with tap water
	5.2.8 Piper	ter and 5 mL pipette
	5.2.9 Alun	ninum foil
	5.2.10 Cut o	off syringe (diameter about 22 mm)
	5.2.11 Rule	r and the first
	5.2.12 Scal	pel
	5.2.13 Sam	ole labels and tape
	5.2.14 Erlei	nmeyer flask with one-hole stopper
	5.2.15 300r	nL filter funnel with magnetic base (For field filtering)
		m glass fiber filters, (Like Millipore Cat. No. APFF04700)
	5.2.17 Vacu	num system (3-4 psi) (For field filtering)
		num source or pump capable of maintaining a vacuum up to 6 in. (For laboratory filtering)
		filtering Apparatus, (Like Gelman Sciences Cat. No. 4205) (For ratory filtering)
	5.2.20 Mic	rospatula
	5.2.21 15m	L centrifuge tube with screw cap
	5.2.22 Coo	ler (ice or dry ice to be determined by project)

SOP Number: Revision EA001 01
-------------------------------

- 5.3 Equipment and Supplies for Water Column Sampling
  - 5.3.1 Glass container (which holds about 0.5 liters)
  - 5.3.2 Graduated cylinder (at least 100 mL)
  - 5.3.3 Aluminum foil and masking tape
  - 5.3.4 Filtering equipment from benthic sampling
  - 5.3.5 Forceps
  - 5.3.6 15mL centrifuge tubes with screw cap
  - 5.3.7 Cooler with sample preservation method to be determined by project

# 6.0 Procedure

- 6.1 For a representative benthic sample, select approximately 15 rocks from the middle of the stream. Rocks should not be collected from margin areas because they may be light limited.
- 6.2 Determine the angle of light at all locations where rocks are collected using the clinometer. If the angle is greater than 45°, it can be assumed that the rocks at that location are not light limited and can be included in the sample.
- 6.3 Select rocks that have not been recently disturbed. This can be determined by examining the rock and noting differences in coloration due to the presence of algae.
- 6.4 If necessary, bedrock samples can be obtained by chiseling out a section at least 50mm x 50mm.
- 6.5 Place collected samples in a bucket that contains enough water to cover all the rocks.
- 6.6 Fill out all information on NEORSD Chlorophyll a Sampling Field Sheet (Attachment A) regarding stream and weather conditions. Include a drawing of the stream reach where the samples were collected.
- 6.7 Samples should be processed immediately after collection to minimize light degradation.
- 6.8 The rocks should be processed over a pan to allow for the collection of all water used in processing. Be conservative in the amount of water that is used to allow for it all to be collected in the graduated cylinder.
- 6.9 Prior to processing the rocks, cut off the tip of a 5mL pipette.
- 6.10 Place the cut off end of the syringe around a representative area on rock.

SOP Number: EA001	Revision 01		Page 6 of 9
2.1001		Chlorophyll a Sampling and Field Filtering	

- 6.11 Use a non-functioning pen tip to scribe a circle around the inside of the cut off syringe (Figure 1).
- 6.12 Use a squirt bottle to rinse the inside of the syringe into the pan.
- 6.13 Break up algae within the circle by scoring it with a scalpel.
- 6.14 Scrape surface of the rock using the scalpel.
- 6.15 Use the brush to remove the scraped algal mass. Use the squirt bottle to rinse off the scraped material from the brush.
- 6.16 Continue scraping rock until all the algal mass has been removed (Figure 2).
- 6.17 Rinse rock with water.
- 6.18 Measure the diameter of each circle scraped (Figure 3) and record on sample form. Two measurements per circle should be taken and averaged.
- 6.19 Filtering can either be completed in the field or at EMSC. If filtering occurs in the field, a filtering apparatus should be set up using the Erlenmeyer flask, filter funnel, and hand-operated vacuum pump (Figure 4). Filters should be glass fiber with a 47 mm diameter.
- 6.20 Establish a vacuum first. The filter frit should then be wetted before the filter is placed on it.
- 6.21 Composite samples from all rocks collected into one container. Measure total volume of the sample using the graduated cylinder and record on field sheet.
- 6.22 Use an electric drink stirrer to adequately mix the sample.
- 6.23 Take one 5mL aliquot of the algal slurry with the cut off pipette and put into the filter funnel.
- 6.24 After the sample is filtered, remove the filter from the frit using the forceps. Place the filter in a centrifuge tube and completely cover the tube with aluminum foil.
- 6.25 Seal the aluminum foil with masking tape and put on ice. If the samples will be returned to the Environmental Maintenance Service Center (EMSC) at the end of sampling, regular ice can be used. For longer than 12 hours, use dry ice.
- 6.26 Three replicate samples should be done at each site to allow for an assessment of precision.
- 6.27 For every ten samples, put tap water through the filtering procedures for use as a field blank.

SOP Number:	Revision		Page 7 of 9
EA001	01	Chlorophyll a Sampling and Field Filtering	

- 6.28 For use in the determination of water column chlorophyll *a* concentrations, obtain a grab sample from the middle of the stream in the same vicinity in which the rocks were collected.
- 6.29 Filtering of the water column sample can either take place in the field or once back at EMSC.
- 6.30 If filtering in the field, use an electric drink stirrer to adequately mix the sample.
- 6.31 Filter three separate 100 mL samples using the filtering apparatus and glass fiber filters.
- 6.32 After the sample is filtered, remove the filter from the frit using the forceps. Place the filter in a centrifuge tube and completely cover the tube with aluminum foil.
- 6.33 Place centrifuge tubes on ice. If the samples will be returned to the Environmental Maintenance Service Center (EMSC) at the end of sampling, regular ice can be used. For longer than 12 hours, use dry ice.
- 6.34 If samples are not filtered in the field, place them in a cooler filled with regular ice.
- 6.35 Upon return to EMSC, filter the benthic and water column samples if necessary.
  - 6.35.1 Gently agitate the sample to suspend the particulates
  - 6.35.2 Measure the sample in a graduated cylinder: 5mL for the benthic samples and 100mL for the water column samples.
  - 6.35.3 Secure the filtration unit onto the vacuum apparatus.
  - 6.35.4 Place 47 mm glass, fiber filter onto the filtration base.
  - 6.35.5 Filter the sample under vacuum not exceeding 6 in. Hg (20 kPa).
  - 6.35.6 Monitor the pressure of the vacuum during filtration and adjust as needed during the process.
  - 6.35.7 Do not suck the filter dry with the vacuum; instead slowly release the vacuum as the final volume approaches the level of the filter, add 3 drops of magnesium carbonate.
  - 6.35.8 Completely release the vacuum as the last bit of water is pulled through the filter.
  - 6.35.9 Fold the fiber filter in half with the particulate matter inside.

SOP Number:	Revision		Page 8 of 9
EA001	01	Chlorophyll a Sampling and Field Filtering	
			1

- 6.35.10 Lightly blot the outside of the filter with a paper towel to remove excess moisture.
- 6.35.11 Remove the filter from the filtration unit with smooth tip tweezers.
- 6.35.12 Place the filter into a 15-mL screw-cap centrifuge tube and cover the outside of the tube with foil.
- 6.36 Enter sample collection times, field parameters and any necessary observations into LabLynx.
- 6.37 Print chain of custody forms from LabLynx and hand deliver along with the samples to the Sample Control Specialist or an Analytical Services Supervisor in the sample receiving area. The Chain of Custody(s) must be signed off by the WQIS Investigator, or QDC Level 3 for Chemistry if credible data is required, and either the Sample Control Specialist or Analytical Services Supervisor.

# 7.0 References

7.1 U.S. Environmental Protection Agency. (1997). Method 445.0 *In Vitro* determination of chlorophyll *a* and pheophytin *a* in marine and freshwater algae by fluorescence (Revision 1.2). Cincinnati, OH: National Exposure Research Laboratory, Office of Research and Development.

# 8.0 Revision History

7/20/2010 - Original SOP

3/28/2011 - Added description for laboratory filtering of samples



Figure 1. Scribing of circle inside syringe



Figure 2. Rock with algae scraped off



Figure 3. Measurement of scraped area



Figure 4. Filtering set-up

# Appendix G

ChieEn	FISH DATA SHEET	Sheet ID For Office I	Use Only	New Station (requires lat/long & county	Mix	Zone		Pag	зе	_of	
Station ID		River Code		RM	Date			_Tir	ne_		
				Location							
Lat	Long	,	County		ALP _		_ Tir	ne F	ished	1	
Crew		Netter	Oth	ers		Sam	pler '	Туре	·		
Distance	Flow	Temp. C	Secchi	Source	Project_						
	Number Tot Weighed Cour			WeightsCou	ints	Defo	mities	, Erosi	ions, L	ALIE Lesions n one	s, Tumo
						D	Е	L	T	M	*
V 10x	<u> </u>										
						D	Е	L	Т	M	*
V 10x						_					
V 10X						D	Е	L	Т	M	*
											_
V 10x						D	Е	L	Т	M	*
V 10x											
						D	Е	L	T	M	*
V 10x						_					
104						D	Е	L	Т	M	*
V 10x						D	Е	L	Т	M	*
V 10x						D	Е	L	Т	M	*
							L	L	1	IVI	
V 10x						_					
						D	Е	L	Т	М	*
						_					
V 10v	1	1				- 1	1	1	1 /	, ,	

<sup>\*</sup> A-anchor worm; B-black spot; C-leeches; F-fungus; N-blind; P-parasites; S-emaciated, W-swirled scales Y-popeye; Z-other

	Fine	Code	Number Weighed	Total Counted	Total Weight	WeightsCour	nts		Pa	ige -		of -	
10	1,1112	Couc	Vielgheu	Counted	weight			D	Е	L	Т	M	*
ŀ	$\mathbf{V}$	10x											
11	•	10x						D	Е	L	Т	M	*
``													
ŀ	V	10x						D	Е	L	Т	M	*
12													
	V	10x											
13								D	Е	L	Т	M	*
Ì	V	10x											
14								D	Е	L	Т	M	*
	V	10x											
ا								D	Е	L	Т	M	*
15													
ŀ	V	10-											
ł	V	10x						D	Е	L	T	M	*
16													
	V	10x						D	E	I.	T	М	*
17											1		
	V	10x							-	-	-		
18								D	Е	L	T	M	*
	V	10x											
19								D	Е	L	T	M	*
ŀ	V	10x											
أي								D	Е	L	Т	M	*
20				1	1								
	$\mathbf{V}$	10x											
ŀ	•	IUX						D	Е	L	T	M	*
21													
[	V	10x											

# Appendix H



# **Qualitative Habitat Evaluation Index and Use Assessment Field Sheet**



Stream & Location:	<i>RM:</i>	_ <b>.</b> <i>Date:</i>	//	
Scorers Full Name & Affiliation:_		Ohio Regional S		
River Code:=STORET #:(NAD 83 - decimal °) =	/8		Office ve loc	eation
1] SUBSTRATE Check ONLY Two substrate TYPE BOXES; estimate % or note every type present Check O	NE ( <i>Or 2</i> &	average)		
BEST TYPES POOL RIFFLE OTHER TYPES POOL RIFFLE ORIGIN		QUAL		
□ □ BLDR /SLABS [10]       □ □ □ HARDPAN [4]       □ □ LIMESTONE [1]         □ □ BOULDER [9]       □ □ DETRITUS [3]       □ □ TILLS [1]	SILT	HEAVY [-     MODER A	-	ubstrate
□ □ COBBLE [8]       □ □ MUCK [2]       □ WETLANDS [0]         □ □ GRAVEL [7]       □ □ SILT [2]       □ HARDPAN [0]	SILI	☐ NORMAL ☐ FREE [1]	[0]	
	OF DDEON	EXTENS		
NUMBER OF BEST TYPES: 4 or more [2] sludge from point-sources)	EMB JAK	S NORMAL	TE [-1] M	aximum 20
Comments 3 or less [0] SHALE [-1]		□ NONE [1]		20
COAL FINES [-2]				
2] ///STREAM COVER Indicate presence 0 to 3: 0-Absent; 1-Very small amounts or if more common quality; 2-Moderate amounts, but not of highest quality or in small amounts or	n of margina	al AMO	UNT	
quality; 3-Highest quality in moderate or greater amounts (e.g., very large boulders in deep or fast water, diameter log that is stable, well developed rootwad in deep / fast water, or deep, well-defined, functional	large	Check ONE (C		je)
UNDERCUT BANKS [1] POOLS > 70cm [2] OXBOWS, BACKWATE	_	MODERATE		
OVERHANGING VEGETATION [1] ROOTWADS [1] AQUATIC MACROPHYT SHALLOWS (IN SLOW WATER) [1] BOULDERS [1] LOGS OR WOODY DEB		☐ SPARSE 5-< ☐ NEARLY AB		[1]
ROOTMATS [1]			Cover	
Comments			Maximum 20	
3] CHANNEL MORPHOLOGY Check ONE in each category (Or 2 & average)				
SINUOSITY DEVELOPMENT CHANNELIZATION STABILITY				
☐ HIGH [4]       ☐ EXCELLENT [7]       ☐ NONE [6]       ☐ HIGH [3]         ☐ MODERATE [3]       ☐ GOOD [5]       ☐ RECOVERED [4]       ☐ MODERATE [2]				
□ LOW [2]       □ FAIR [3]       □ RECOVERING [3]       □ LOW [1]         □ NONE [1]       □ RECENT OR NO RECOVERY [1]			Channel	
Comments			Maximum 20	J
AT DANK EDOCION AND DIDADIAN ZONES. LONG.			20	
4] BANK EROSION AND RIPARIAN ZONE Check ONE in each category for EACH BANK (Or River right looking downstream RIPARIAN WIDTH FLOOD PLAIN QUALITY	•	& average)		
$\perp$ R EROSION $\square$ WIDE > 50m [4] $\square$ FOREST, SWAMP [3]		CONSERVATIO		
□ □ NONE / LITTLE [3] □ □ MODERATE 10-50m [3] □ □ SHRUB OR OLD FIELD [2] □ □ MODERATE [2] □ □ NARROW 5-10m [2] □ □ RESIDENTIAL, PARK, NEW FIELD		JRBAN OR IND MINING / CONS		
☐ ☐ HEAVY / SEVERE [1] ☐ ☐ VERY NARROW < 5m [1] ☐ ☐ FENCED PASTURE [1]	Indicate	e predominant la	and use(s)	
□ □ NONE [0] □ OPEN PASTURE, ROWCROP [0]  Comments	past 10	00m riparian. I	<i>Riparian</i> Maximum	
		,	10	
5] POOL / GLIDE AND RIFFLE / RUN QUALITY MAXIMUM DEPTH CHANNEL WIDTH CURRENT VELOCITY		Recreation	Potentia	ī
Check <b>ONE</b> (ONLY!) Check ONE (Or 2 & average) Check ALL that apply			Contact	
□ > 1m [6] □ POOL WIDTH > RIFFLE WIDTH [2] □ TORRENTIAL [-1] □ SLOW [1] □ 0.7-<1m [4] □ POOL WIDTH = RIFFLE WIDTH [1] □ VERY FAST [1] □ INTERSTIT	ΊΔΙ [-1]	Secondar (circle one and co		
$\square$ 0.4-<0.7m [2] $\square$ POOL WIDTH < RIFFLE WIDTH [0] $\square$ FAST [1] $\square$ INTERMITI	ENT [-2]	(circle one and co		<u>"</u>
$\square$ 0.2-<0.4m [1] $\square$ MODERATE [1] $\square$ EDDIES [1] $\square$ < 0.2m [0] Indicate for reach - pools and rifi			Pool / Current	
Comments			Maximum 12	
Indicate for functional riffles; Best areas must be large enough to support a	popula	tion	RIFFLE [me	tric=01
of riffle-obligate species: Check ONE (Or 2 & average).  RIFFLE DEPTH RUN DEPTH RIFFLE / RUN SUBSTRATE RIFF	LE / RUI	N EMBEDDE		410-01
☐ BEST AREAS > 10cm [2] ☐ MAXIMUM > 50cm [2] ☐ STABLE (e.g., Cobble, Boulder) [2]		ONE [2]		
□ BEST AREAS 5-10cm [1]       □ MAXIMUM < 50cm [1]	Пм	OW [1] ODERATE [0]	Riffle /	
[metric=0]  Comments		XTENSIVE [-1]	Run Maximum 8	
6] GRADIENT ( ft/mi) UERY LOW - LOW [2-4] %POOL:	%GLIDE	::		
DRAINAGE AREA     MODERATE [6-10]	%GLIDE RIFFLE%	=	Gradient Maximum	

AJ SAMPLI Check A	ED REACH  ALL that apply	Comment RE: Reach consistency/	Is reach typical of steam?, Recreation	n/Observed - Inferred, Other	r/Sampling observations, Concerns, Acc	ess directions, etc.
METHOD  ☐ BOAT	STAGE 1st -sample pass- 2nd					
<ul><li> WADE</li><li> L. LINE</li><li> OTHER</li></ul>	☐ HIGH ☐ ☐ ☐ UP ☐ ☐ NORMAL ☐					
DISTANCE	☐ LOW ☐ ☐ DRY ☐					
□ 0.5 Km □ 0.2 Km □ 0.15 Km □ 0.12 Km □ 0.12 Km □ OTHER  meters	CLARITY  1stsample pass 2nd  < 20 cm  ☐ 20-<40 cm ☐ 40-70 cm ☐ > 70 cm/ CTB ☐ SECCHI DEPTH	☐ INVASIVE MACROPHYTES ☐ EXCESS TURBIDITY ☐ DISCOLORATION ☐ FOAM / SCUM	DJ MAINTENANCE  PUBLIC / PRIVATE / BOTH / NA  ACTIVE / HISTORIC / BOTH / NA  YOUNG-SUCCESSION-OLD  SPRAY / SNAG / REMOVED  MODIFIED / DIPPED OUT / NA  LEVEED / ONE SIDED	Circle some & COMMENT	EJ ISSUES WWTP / CSO / NPDES / INDUSTRY HARDENED / URBAN / DIRT&GRIME CONTAMINATED / LANDFILL BMPs-CONSTRUCTION-SEDIMENT LOGGING / IRRIGATION / COOLING BANK / EROSION / SURFACE	FI MEASUREMENTS  x width x depth max. depth x bankfull width bankfull x depth
CANOP	· · · · · · · · · · · · · · · · · · ·	☐ NUISANCE ODOR	RELOCATED / CUTOFFS MOVING-BEDLOAD-STABLE ARMOURED / SLUMPS ISLANDS / SCOURED		FALSE BANK / MANURE / LAGOON WASH H <sub>2</sub> 0 / TILE / H <sub>2</sub> 0 TABLE ACID / MINE / QUARRY / FLOW NATURAL / WETLAND / STAGNANT	W/D ratio bankfull max. depth floodprone x <sup>2</sup> width entrench. ratio
☐ 10%-<30% ☐ <10%- CLO	CJ RECRI	EATION AREA DEPTH  POOL: □>100ft² □>3ft	IMPOUNDED / DESICCATED FLOOD CONTROL / DRAINAGE		PARK / GOLF / LAWN / HOME ATMOSPHERE / DATA PAUCITY	Legacy Tree:

Stream Drawing:

# Appendix I



Division of Wildlife Headquarters 2045 Morse Road, Bldg. G Columbus, Ohio 43229-6693 1-800-WILDLIFE

Scott Zody

**DATE ISSUED** 

Chief, Division of Wildlife

4/5/2012

Others authorized on permit

YES

S (SEE ATTACHMENT)

JOHN W. RHOADES NEORSD 4747 EAST 49TH ST, CUYAHOGA HEIGHTS, OH 44125-1

WILD ANIMAL PERMIT:

SCIENTIFIC COLLECTION

SOCIAL SECURITY NUMBER:

XXX-XX-7681

is hereby granted permission to take, possess, and transport at any time and in any manner specimens of wild animals, subject to the conditions and restrictions listed below or any documents accompanying this permit.

This permit, unless revoked earlier by the Chief, Division of Wildlife, is effective

13-84

from:

3/16/2012

to:

3/15/2013

This permit must be carried while collecting wild animals and be exhibited to any person on demand

## THIS PERMIT IS RESTRICTED TO THE FOLLOWING

- 1. Permittee may collect fish, macroinvertebrates, amphibians and mussels for survey and inventory purposes. All endangered species are to be released at site of capture. Dead mussel shells not easily idenitified, may be collected and taken to NEORSD.
- 2. Permittee must consult with Wildlife's Stream Conservation and Environmental Assessment Unit (SCEA) prior to conducting any wild animal work associated with compliance requirements of the Clean Water Act (CWA) Section 401 and/or 404. Contact the unit at 614/265-6346 (John Navarro).
- 3. 24 hours prior to setting trap nets or gillnets, contact must be made with the local wildlife officer or nearest district office to advise location and duration of sampling. All vouchers are to be deposited at NEORSD.
- 4. Collection is prohibited in Big Darby, Little Darby, tributaries to and the east branch of the Chagrin river north of I-90, Fish Creek (Williams County) and Division of Wildlife property without explicit written permission from the Division of Wildlife.
- 5. Permittee must provide an annual report of collecting activities in the Diversity Database Excel spreadsheet format to the Division of Wildlife. Report shall provide species, quantity and locations of collection.

### **Locations of Collecting**

STATEWIDE WITH NOTED EXCEPTIONS

Equipment and method used in collection:

SEINES, TRAP NETS AND ELECTROSHOCKER.

Name and number of each species to be collected:

FISH, MACROINVERTEBRATES, MUSSELS AND AMPHIBIANS AS REQUIRED. DEAD MUSSEL SHELLS MAY ALSO BE COLLECTED AS NECESSARY FOR IDENTIFICATION. ALL FISH (EXCEPT VOUCHER SPECIES) MUST BE RELEASED AT THE COLLECTION SITE. ALL ENDANGERED SPECIES MUST BE IMMEDIATELY RELEASED.

# **RESTRICTIVE DOCUMENTS ACCOMPANYING THIS PERMIT?** NO

This permit is not valid for collecting migratory birds, their nests, or eggs unless a current permit from the U.S. Fish and Wildlife Service has been obtained.

NO ENDANGERED SPECIES MAY BE TAKEN WITHOUT WRITTEN PERMISSION FROM THE CHIEF



# **ATTACHMENT**

This attachment to Scientific Collecting Permit #13-84 authorizes the following persons to conduct the activities listed on the permit, within the conditions and restrictions set forth. Each person must carry and exhibit upon request, a copy of the permit and this attachment when conducting any of the listed activities. The person named on the permit assumes full responsibility for the actions of the persons on this list and for completing and submitting all required reports.

<u>Name</u>	SSN or Driver License
SETH HOTHEM	XXX-XX-6166
THOMAS ZABLOTNY	XXX-XX-6448
JON BRAUER	SJ925295
FRANCISO RIVERA	XXX-XX-5886
JILLIAN NOVAK	SA294701
ROBIN HALPERIN	RP564031
RON MAICHLE	XXX-XX-8924
KRISTINA GRANLUND	SJ501394
ELIZABETH TOOT-LEVY	RJ947174

# Appendix J

# DEPARTMENT OF ENVIRONMENTAL PROTECTION COMMONWEALTH OF PENNSYLVANIA

OFFICE OF FIELD OPERATIONS
BUREAU OF LABORATORIES



Certifies that



# NORTHEAST OHIO REGIONAL SEWER DISTRICT ANALYTICAL SERVICES **CUYAHOGA HEIGHTS, OH 44125** 4747 EAST 49TH STREET 68-03670

Having duly met the requirement of
The Act of June 29, 2002 (P.L. 596, No. 90)
dealing with Environmental Laboratory Accreditation
(27 Pa. C.S. §§4101-4113) and the
National Environmental Laboratory Accreditation Conference Standard

is hereby approved as an

# Accredited Laboratory

As more fully described in the attached Scope of Accreditation

Expiration Date: 11/30/2012 Certificate Number: 005

Continued accreditation status depends on successful ongoing participation in the Program

To be conspicuously displayed at the Laboratory

Not valid unless accompanied by a valid Scope of Accreditation

Shall not be used to imply endorsement by the Commonwealth of Pennsylvania

Customers are urged to verify the laboratory's current accreditation status PA DEP is a NELAP recognized accreditation body

Aaren(S) Alger, Chief Laboratory Accreditation Program Bureau of Laboratories

# Appendix K

## References

- Chlorophyll a Sampling and Field Filtering Standard Operating Procedure (SOP-EA001-00)
- Ohio Environmental Protection Agency. (1987a). *Biological criteria for the protection of aquatic life: Volume II. Users manual for biological field assessment of Ohio surface waters* (Updated January 1988; September 1989; November 2006; August 2008). Columbus, OH: Division of Water Quality Monitoring and Assessment.
- Ohio Environmental Protection Agency. (1987b). Biological criteria for the protection of aquatic life: Volume III. Standardized biological field sampling and laboratory methods for assessing fish and macroinvertebrate communities (Updated September 1989; March 2001; November 2006; and August 2008). Columbus, OH: Division of Water Quality Monitoring and Assessment.
- Ohio Environmental Protection Agency. (2006a). *Methods for assessing habitat in flowing waters: using the Qualitative Habitat Evaluation Index (QHEI)*. (Ohio EPA Technical Bulletin EAS/2006-06-1). Columbus, OH: Division of Surface Water; Division of Ecological Assessment Section.
- Ohio Environmental Protection Agency. (2009b). *State of Ohio Water Quality Standards Ohio Administrative Code Chapter 3745-1* (Revision: Adopted July 9, 2009; Effective October 9, 2009). Columbus, OH: Division of Surface Water, Standards and Technical Support Section.
- Ohio Environmental Protection Agency. (2009a). *Ohio EPA manual of surveillance methods and quality assurance practices*. Columbus, OH: Divisions of Surface Water and Environmental Services.